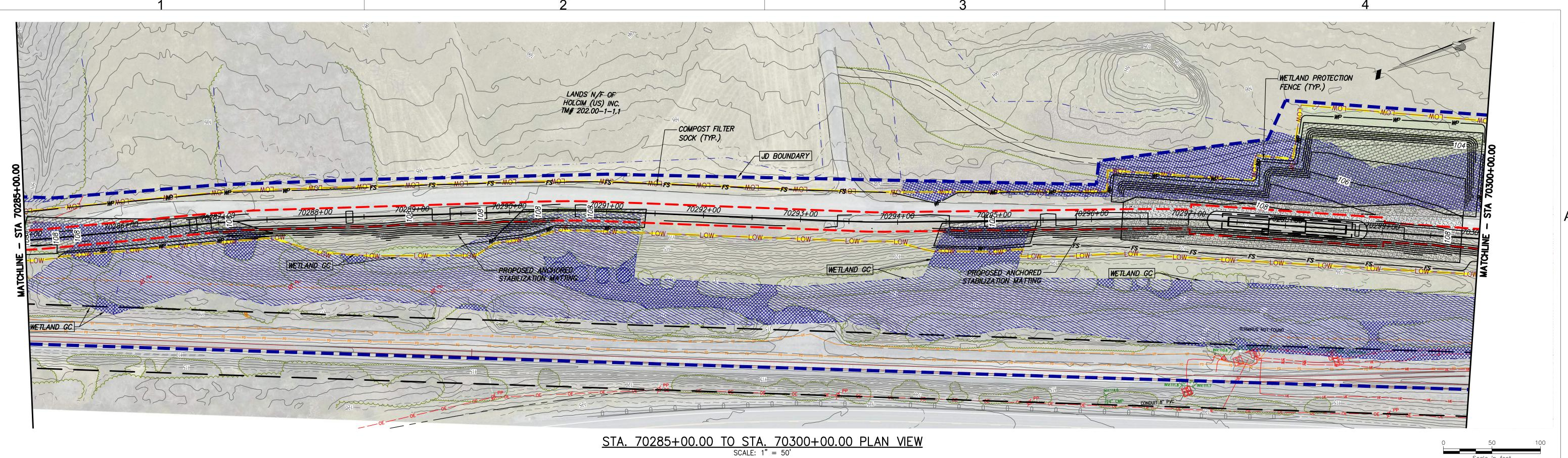






		1						
								(
ARE ACTING UNDER THE PROFESSIONAL ENGINEER, ARC OR LAND SURVEYOR TO ALTE ITEM BEARING THE STAMP OF ALTERED, THE ALTERING ENG ARCHITECT OR LAND SURVEYO AND INCLUDE THE NOTATION THEIR SIGNATURE, THE DATE								
	IT IS A VIOLATION OF LAW FOR ANY PERSON, UNLESS THEY		F	03/17/2023	FINAL SUBMISSION	BL	JL	
	ARE ACTING UNDER THE DIRECTION OF A LICENSED PROFESSIONAL ENGINEER, ARCHITECT, LANDSCAPE ARCHITECT		E	01/24/2023	DRAFT FINAL SUBMISSION	RB	JL	
	OR LAND SURVEYOR TO ALTER AN ITEM IN ANY WAY. IF AN ITEM BEARING THE STAMP OF A LICENSED PROFESSIONAL IS		D	11/16/2022	PRELIMINARY DRAFT FINAL SUBMISSION	RB	JL	
	ALTERED, THE ALTERING ENGINEER, ARCHITECT, LANDSCAPE ARCHITECT OR LAND SURVEYOR SHALL STAMP THE DOCUMENT AND INCLUDE THE NOTATION "ALTERED BY" FOLLOWED BY THEIR SIGNATURE, THE DATE OF SUCH ALTERATION, AND A		С	04/29/2022	60% DESIGN SUBMISSION	RB	JL	1
			В	03/22/2022	PRELIMINARY DESIGN DEVELOPMENT	BV	ТК	
	SPECIFIC DESCRIPTION OF THE ALTERATION.		Α	02/14/2022	PRELIMINARY PROGRESS	BV	ТК	
			No.	DATE	SUBMITTAL / REVISION DESCRIPTION	DB	APP	DRA

	KIEWIT PROJECT NO.		
CHAMPLAIN HUDSON POWER EXPRESS	21162		
SEGMENT 11 (PACKAGE 7A) - CSX: CATSKILL	KC PROJECT NO.		
	120174		
EROSION AND SEDIMENT CONTROL PLAN	DRAWING NO.		
STA. 70270+00.00 TO STA. 70285+00.00	C-416		
SCALE AS SHOWN	DATE 03/17/2023		
RAWN BY: BL DESIGNED BY: SL APPROVED BY: JL REV. NO. F	SH.NO. XX OF		



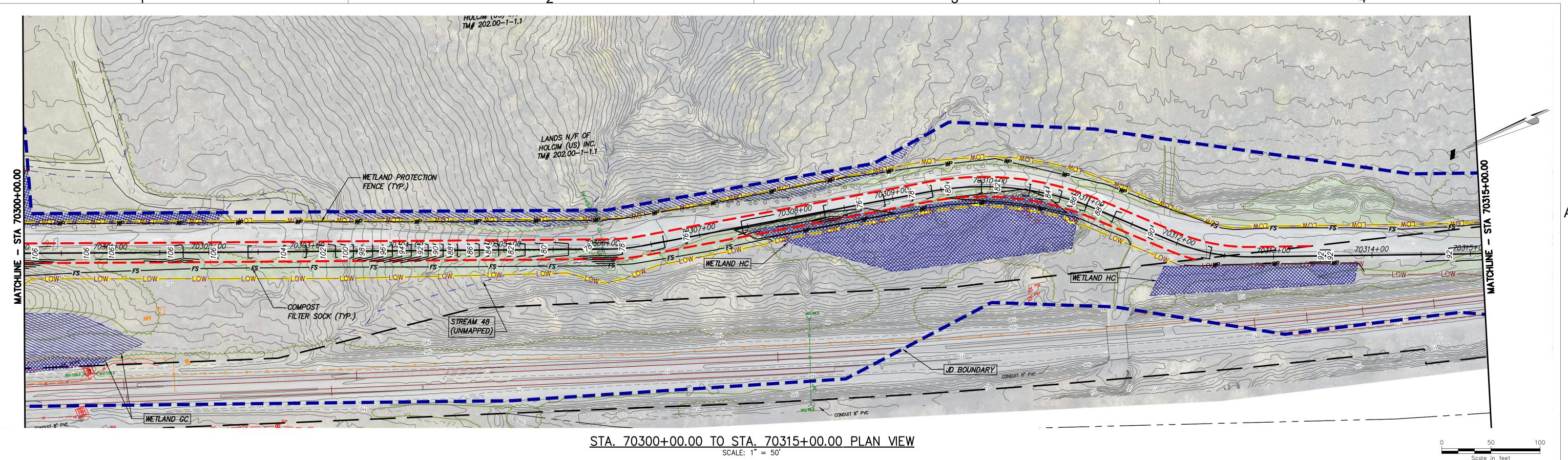






			1
IT IS A VIOLATION OF LAW FOR ANY PERSON, UNLESS THEY ARE ACTING UNDER THE DIRECTION OF A LICENSED F 03/17/2023 FINAL SUBMISSION	BL	JL	1
professional engineer, architect, landscape architect E 01/24/2023 DRAFT FINAL SUBMISSION	RB	JL	
	RB	JL	
	RB	JL	
ment slow toke, the brief soon heleful tok, had h	BV	ΤK	
SPECIFIC DESCRIPTION OF THE ALTERATION. A 02/14/2022 PRELIMINARY PROGRESS	BV	ΤK	ļ
No. DATE SUBMITTAL / REVISION DESCRIPTION	DB ,	APP	DR

KIEWIT PROJECT NO. CHAMPLAIN HUDSON POWER EXPRESS 21162 SEGMENT 11 (PACKAGE 7A) - CSX: CATSKILL KC PROJECT NO. 120174 EROSION AND SEDIMENT CONTROL PLAN DRAWING NO. STA. 70285+00.00 TO STA. 70300+00.00 **C-417** DRAWN BY: BL DESIGNED BY: SL APPROVED BY: JL SCALE REV. NO. AS SHOWN DATE F SH.NO. 03/17/2023 XX OF





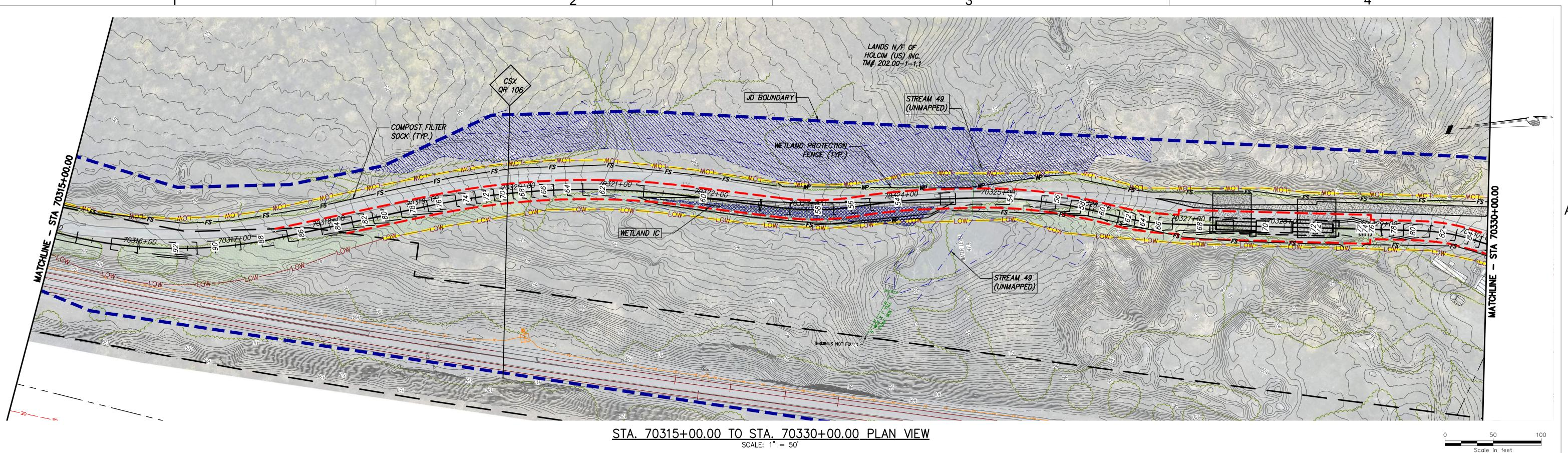




	IT IS A VIOLATION OF LAW FOR ANY PERSON, UNLESS THEY ARE ACTING UNDER THE DIRECTION OF A LICENSED PROFESSIONAL ENGINEER, ARCHITECT, LANDSCAPE ARCHITECT OR LAND SURVEYOR TO ALTER AN ITEM IN ANY WAY. IF AN ITEM BEARING THE STAMP OF A LICENSED PROFESSIONAL IS ALTERED, THE ALTERING ENGINEER, ARCHITECT, LANDSCAPE ARCHITECT OR LAND SURVEYOR SHALL STAMP THE DOCUMENT AND INCLUDE THE NOTATION "ALTERED BY" FOLLOWED BY THEIR SIGNATURE, THE DATE OF SUCH ALTERATION, AND A SPECIFIC DESCRIPTION OF THE ALTERATION.						(
		F	03/17/2023	FINAL SUBMISSION	BL	JL	
		Е	01/24/2023	DRAFT FINAL SUBMISSION	RB	JL	1
		D	11/16/2022	PRELIMINARY DRAFT FINAL SUBMISSION	RB	JL	1
		С	04/29/2022	60% DESIGN SUBMISSION	RB	JL	1
		В	03/22/2022	PRELIMINARY DESIGN DEVELOPMENT	BV	TK]
		А	02/14/2022	PRELIMINARY PROGRESS	BV	TK	
		No.	DATE	SUBMITTAL / REVISION DESCRIPTION	DB	APP	DRA

KIEWIT PROJECT NO. CHAMPLAIN HUDSON POWER EXPRESS 21162 SEGMENT 11 (PACKAGE 7A) - CSX: CATSKILL KC PROJECT NO. 120174 EROSION AND SEDIMENT CONTROL PLAN DRAWING NO. STA. 70300+00.00 TO STA. 70315+00.00 **C-418**

03/17/2023 XX OF

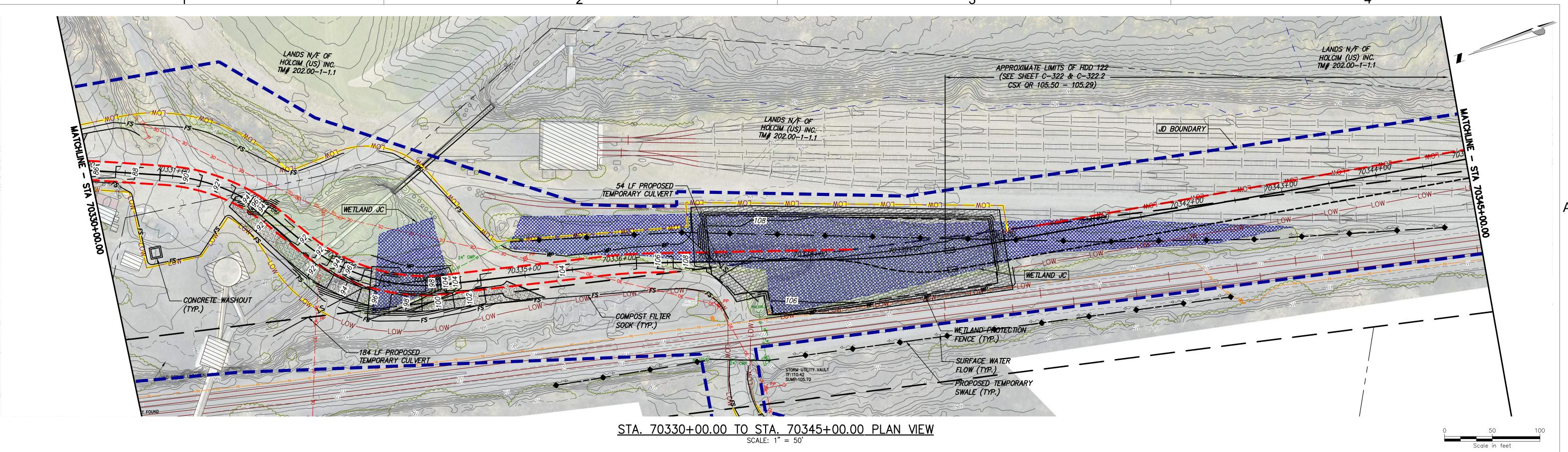






		_						(
		_	_	00/17/0000				
	IT IS A VIOLATION OF LAW FOR ANY PERSON, UNLESS THEY ARE ACTING UNDER THE DIRECTION OF A LICENSED		F	03/17/2023	FINAL SUBMISSION	BL	JL	
	PROFESSIONAL ENGINEER, ARCHITECT, LANDSCAPE ARCHITECT OR LAND SURVEYOR TO ALTER AN ITEM IN ANY WAY. IF AN ITEM BEARING THE STAMP OF A LICENSED PROFESSIONAL IS ALTERED, THE ALTERING ENGINEER, ARCHITECT, LANDSCAPE ARCHITECT OR LAND SURVEYOR SHALL STAMP THE DOCUMENT		Е	01/24/2023	DRAFT FINAL SUBMISSION	RB	JL	
			D	11/16/2022	PRELIMINARY DRAFT FINAL SUBMISSION	RB	JL	
			С	04/29/2022	60% DESIGN SUBMISSION	RB	JL	
	AND INCLUDE THE NOTATION "ALTERED BY" FOLLOWED BY THEIR SIGNATURE, THE DATE OF SUCH ALTERATION, AND A		В	03/22/2022	PRELIMINARY DESIGN DEVELOPMENT	BV	TK	
	SPECIFIC DESCRIPTION OF THE ALTERATION.		А	02/14/2022	PRELIMINARY PROGRESS	BV	TK	
			No.	DATE	SUBMITTAL / REVISION DESCRIPTION	DB	APP	DRA

	CHAMPLAIN HUDSON POWER EXPRESS								
	KE33	21162							
SEGMENT 11 (PAC)	KC PROJECT NO.								
	SEGMENT 11 (PACKAGE 7A) - CSX: CATSKILL								
EROSION AND SEI	EROSION AND SEDIMENT CONTROL PLAN								
STA. 70315+00.0	C-4	419							
		SCALE	AS SHOWN	DATE	03/17/2023				
RAWN BY: BL DESIGNED BY: SL .	APPROVED BY: JL	REV. NO.	F	SH.NO.	XX OF				

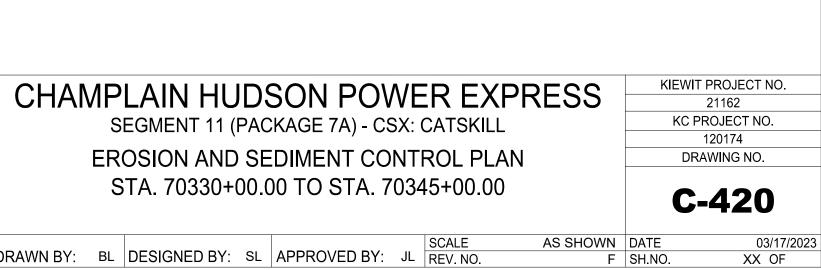


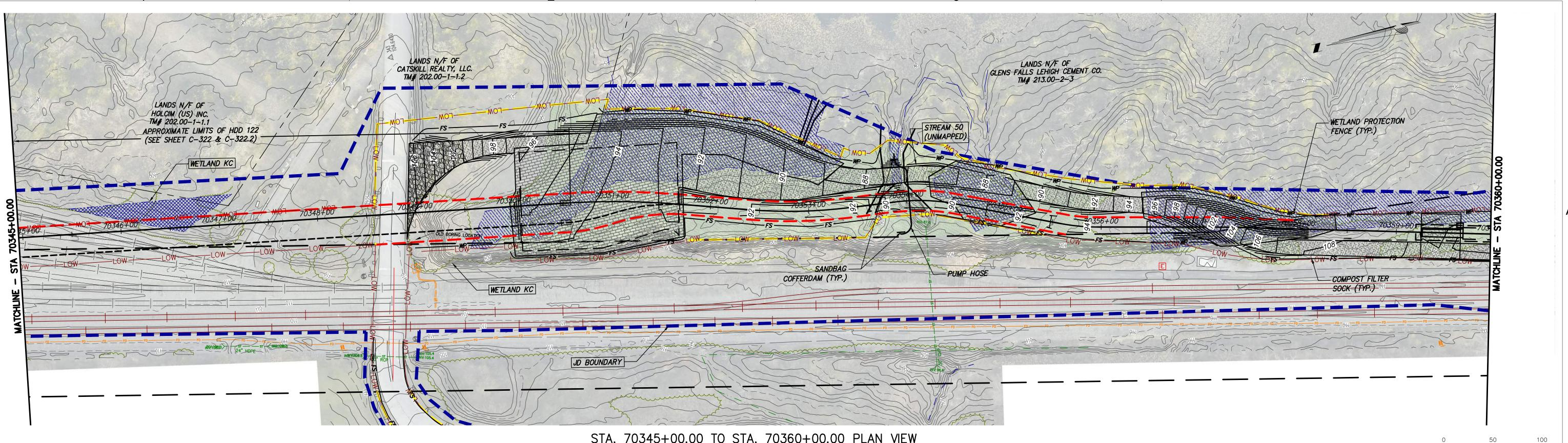






							(
							, L
IT IS A VIOLATION OF LAW FOR ANY PERSON, UNLESS THEY ARE ACTING UNDER THE DIRECTION OF A LICENSED PROFESSIONAL ENGINEER, ARCHITECT, LANDSCAPE ARCHITECT OR LAND SURVEYOR TO ALTER AN ITEM IN ANY WAY. IF AN ITEM BEARING THE STAMP OF A LICENSED PROFESSIONAL IS ALTERED, THE ALTERING ENGINEER, ARCHITECT, LANDSCAPE ARCHITECT OR LAND SURVEYOR SHALL STAMP THE DOCUMENT AND INCLUDE THE NOTATION "ALTERED BY" FOLLOWED BY THEIR SIGNATURE, THE DATE OF SUCH ALTERATION, AND A SPECIFIC DESCRIPTION OF THE ALTERATION.	,	F	03/17/2023	FINAL SUBMISSION	BL	JL	
		Е	01/24/2023	DRAFT FINAL SUBMISSION	RB	JL	
		D	11/16/2022	PRELIMINARY DRAFT FINAL SUBMISSION	RB	JL	
	Т	С	04/29/2022	60% DESIGN SUBMISSION	RB	JL	
		В	03/22/2022	PRELIMINARY DESIGN DEVELOPMENT	BV	ТК	
		Α	02/14/2022	PRELIMINARY PROGRESS	BV	ТК	
	Ν	No.	DATE	SUBMITTAL / REVISION DESCRIPTION	DB	APP	DRA





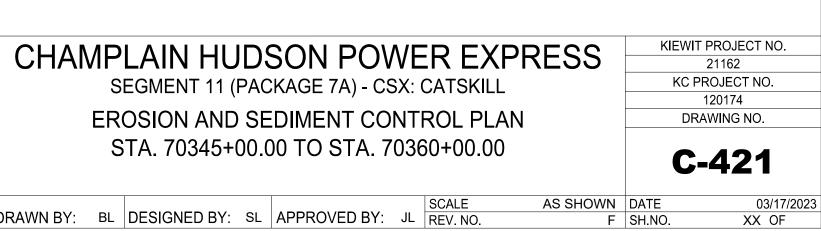






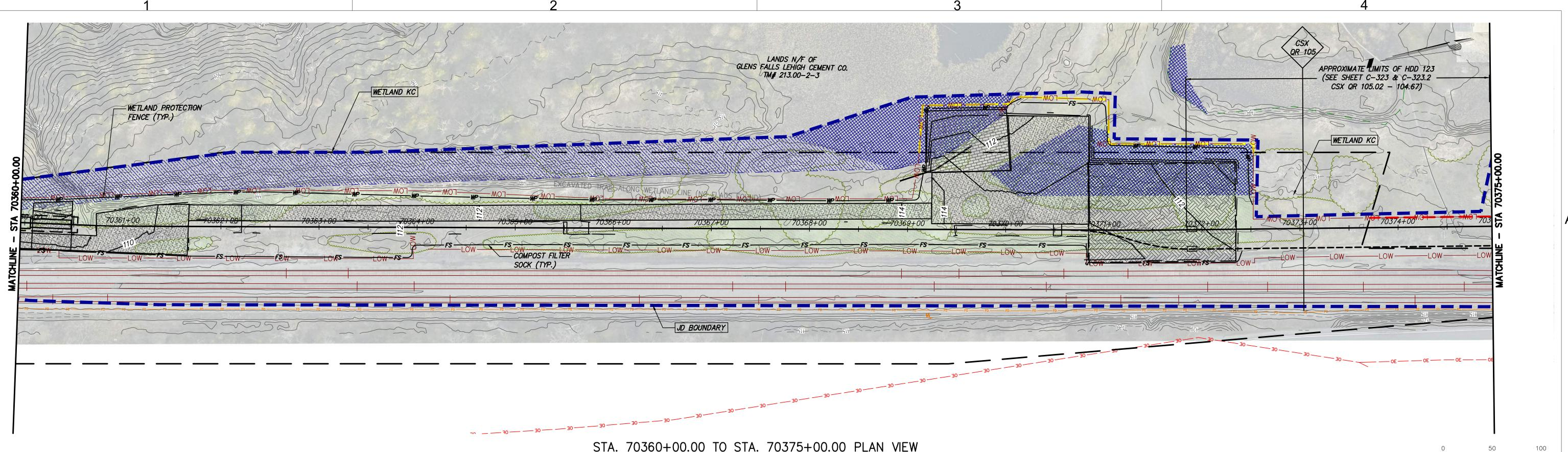
STA. 70345+00.00 TO STA. 70360+00.00 PLAN VIEW SCALE: 1" = 50'

							l (
IT IS A VIOLATION OF LAW FOR		F	03/17/2023	FINAL SUBMISSION	BL	JL	
ARE ACTING UNDER THE DIR PROFESSIONAL ENGINEER, ARCHIT	ECT, LANDSCAPE ARCHITECT	E	01/24/2023	DRAFT FINAL SUBMISSION	RB	JL	
OR LAND SURVEYOR TO ALTER A ITEM BEARING THE STAMP OF A	LICENSED PROFESSIONAL IS	D	11/16/2022	PRELIMINARY DRAFT FINAL SUBMISSION	RB	JL	
ALTERED, THE ALTERING ENGINEE ARCHITECT OR LAND SURVEYOR SI	HALL STAMP THE DOCUMENT	С	04/29/2022	60% DESIGN SUBMISSION	RB	JL	
AND INCLUDE THE NOTATION "A THEIR SIGNATURE, THE DATE OF	SUCH ALTERATION, AND A	В	03/22/2022	PRELIMINARY DESIGN DEVELOPMENT	BV	ТК	
SPECIFIC DESCRIPTION O	F THE ALTERATION.	A	02/14/2022	PRELIMINARY PROGRESS	BV	ТК	
		No.	DATE	SUBMITTAL / REVISION DESCRIPTION	DB	APP	DRA



B

Scale in feet

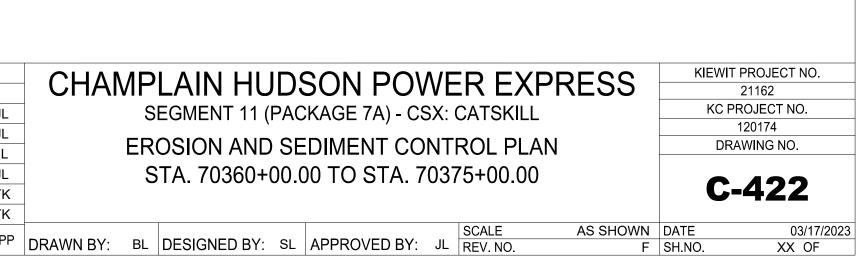






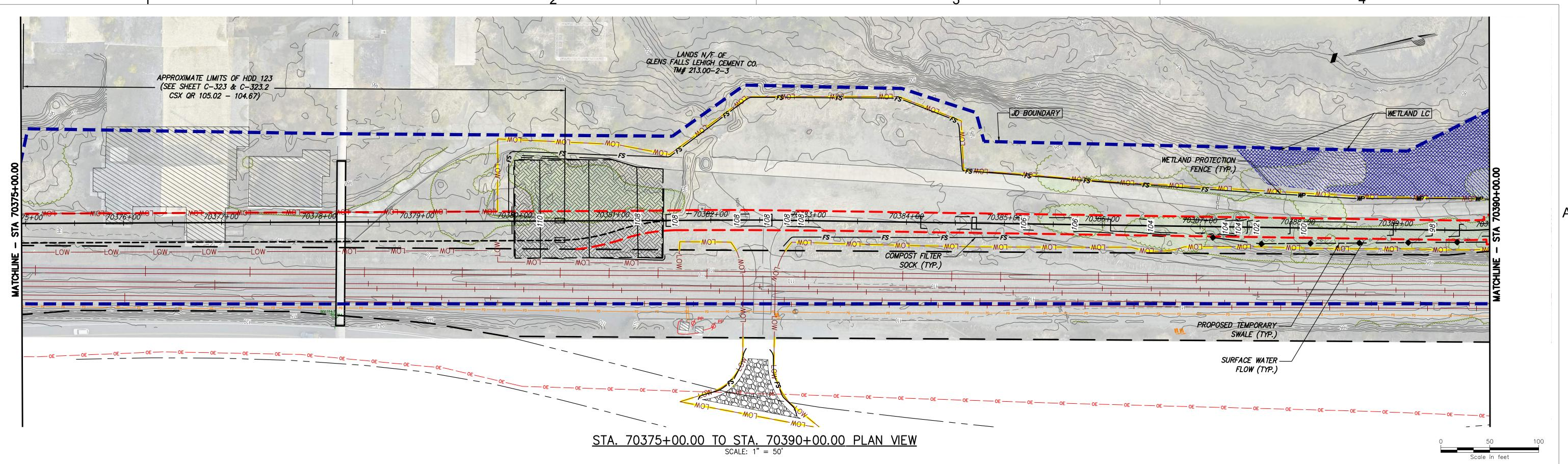
STA. 70360+00.00 TO STA. 70375+00.00 PLAN VIEW SCALE: 1" = 50'

								(
		F	03/17/2023	FINAL SUBMISSION	BL	JL	1	
	ARE ACTING UNDER THE DIRECTION OF A LICENSED PROFESSIONAL ENGINEER, ARCHITECT, LANDSCAPE ARCHITECT OR LAND SURVEYOR TO ALTER AN ITEM IN ANY WAY. IF AN ITEM BEARING THE STAMP OF A LICENSED PROFESSIONAL IS ALTERED, THE ALTERING ENGINEER, ARCHITECT, LANDSCAPE ARCHITECT OR LAND SURVEYOR SHALL STAMP THE DOCUMENT AND INCLUDE THE NOTATION "ALTERED BY" FOLLOWED BY THEIR SIGNATURE, THE DATE OF SUCH ALTERATION, AND A SPECIFIC DESCRIPTION OF THE ALTERATION.		E	01/24/2023	DRAFT FINAL SUBMISSION	RB	JL]
ITEM BEARING 1			D	11/16/2022	PRELIMINARY DRAFT FINAL SUBMISSION	RB	JL]
ARCHITECT OR L			С	04/29/2022	60% DESIGN SUBMISSION	RB	JL	1
THEIR SIGNATU			В	03/22/2022	PRELIMINARY DESIGN DEVELOPMENT	BV	ТК]
SPECIFI			Α	02/14/2022	PRELIMINARY PROGRESS	BV	TK	1
			No.	DATE	SUBMITTAL / REVISION DESCRIPTION	DB	APP	DRA



B

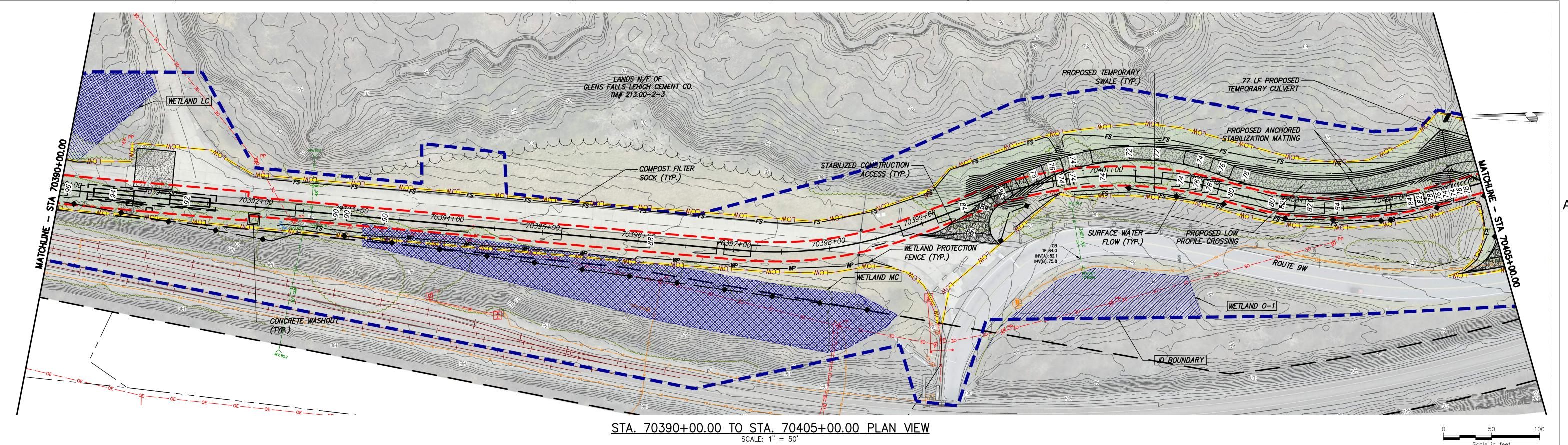
Scale in fe





	IT IS A VIOLATION OF LAW FOR ANY PERSON, UNLESS THEY ARE ACTING UNDER THE DIRECTION OF A LICENSED PROFESSIONAL ENGINEER, ARCHITECT, LANDSCAPE ARCHITECT OR LAND SURVEYOR TO ALTER AN ITEM IN ANY WAY. IF AN ITEM BEARING THE STAMP OF A LICENSED PROFESSIONAL IS ALTERED, THE ALTERING ENGINEER, ARCHITECT, LANDSCAPE ARCHITECT OR LAND SURVEYOR SHALL STAMP THE DOCUMENT AND INCLUDE THE NOTATION "ALTERED BY" FOLLOWED BY THEIR SIGNATURE, THE DATE OF SUCH ALTERATION, AND A SPECIFIC DESCRIPTION OF THE ALTERATION.							(
		_	E	03/17/2022	FINAL SUBMISSION	BL		
			E		DRAFT FINAL SUBMISSION	RB	JL	
			D		PRELIMINARY DRAFT FINAL SUBMISSION	RB	JL	
			С	04/29/2022	60% DESIGN SUBMISSION	RB	JL	
			В	03/22/2022	PRELIMINARY DESIGN DEVELOPMENT	BV	ΤK	
			А	02/14/2022	PRELIMINARY PROGRESS	BV	ТК	
			No.	DATE	SUBMITTAL / REVISION DESCRIPTION	DB	APP	DRA

СНАМ	CHAMPLAIN HUDSON POWER EXPRESS								
		21162							
SEGMENT 11 (PACKAGE 7A) - CSX: CATSKILL								ROJECT NO.	
	SEGMENT IT (FACKAGE TA) - COA. CATORIEL								
EROSION AND SEDIMENT CONTROL PLAN							DRAWING NO.		
	C-	423							
					SCALE	AS SHOWN	DATE	03/17/202	
RAWN BY:	BL	DESIGNED BY:	SL	APPROVED BY: JL	REV. NO.	F	SH.NO.	XX OF	



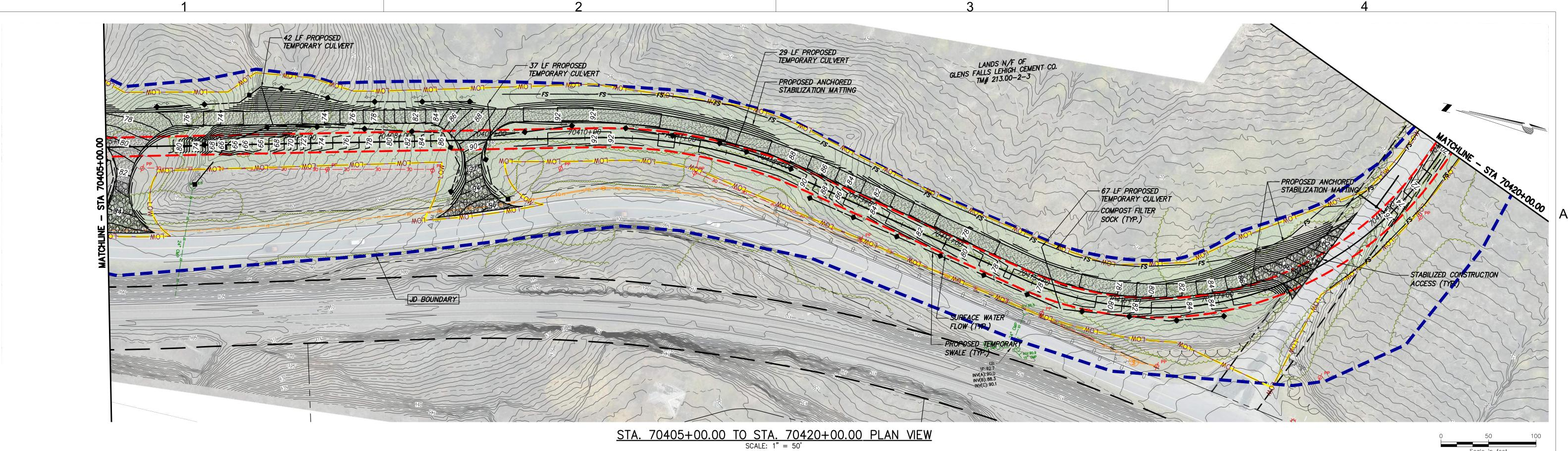






							(
	IT IS A VIOLATION OF LAW FOR ANY PERSON, UNLESS THEY	F	03/17/2023	FINAL SUBMISSION	BL	JL	
PROF	ARE ACTING UNDER THE DIRECTION OF A LICENSED PROFESSIONAL ENGINEER, ARCHITECT, LANDSCAPE ARCHITECT	Е	01/24/2023	DRAFT FINAL SUBMISSION	RB	JL	
	OR LAND SURVEYOR TO ALTER AN ITEM IN ANY WAY. IF AN ITEM BEARING THE STAMP OF A LICENSED PROFESSIONAL IS	D	11/16/2022	PRELIMINARY DRAFT FINAL SUBMISSION	RB	JL]
	ALTERED, THE ALTERING ENGINEER, ARCHITECT, LANDSCAPE ARCHITECT OR LAND SURVEYOR SHALL STAMP THE DOCUMENT AND INCLUDE THE NOTATION "ALTERED BY" FOLLOWED BY THEIR SIGNATURE, THE DATE OF SUCH ALTERATION, AND A SPECIFIC DESCRIPTION OF THE ALTERATION.	С	04/29/2022	60% DESIGN SUBMISSION	RB	JL]
		В	03/22/2022	PRELIMINARY DESIGN DEVELOPMENT	BV	TK	1
		А	02/14/2022	PRELIMINARY PROGRESS	BV	TK	
		No.	DATE	SUBMITTAL / REVISION DESCRIPTION	DB	APP	DRA

								KIEWI	T PROJECT NO.
CHAMPLAIN HUDSON POWER EXPRESS									21162
SEGMENT 11 (PACKAGE 7A) - CSX: CATSKILL							KC I	PROJECT NO.	
							120174		
EROSION AND SEDIMENT CONTROL PLAN							DRAWING NO.		
STA. 70390+00.00 TO STA. 70405+00.00								С	-424
						SCALE	AS SHOWN	DATE	03/17/202
DRAWN BY: B	BL	DESIGNED BY:	SL	APPROVED BY:	JL	REV. NO.	F	SH.NO.	XX OF

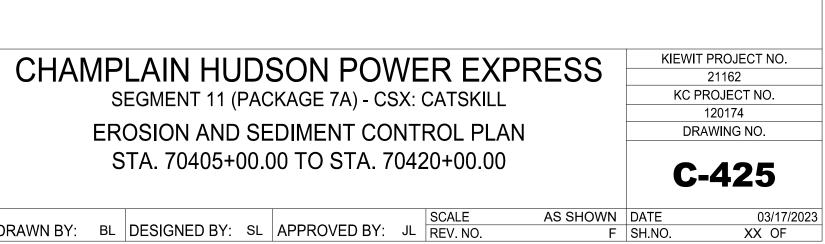


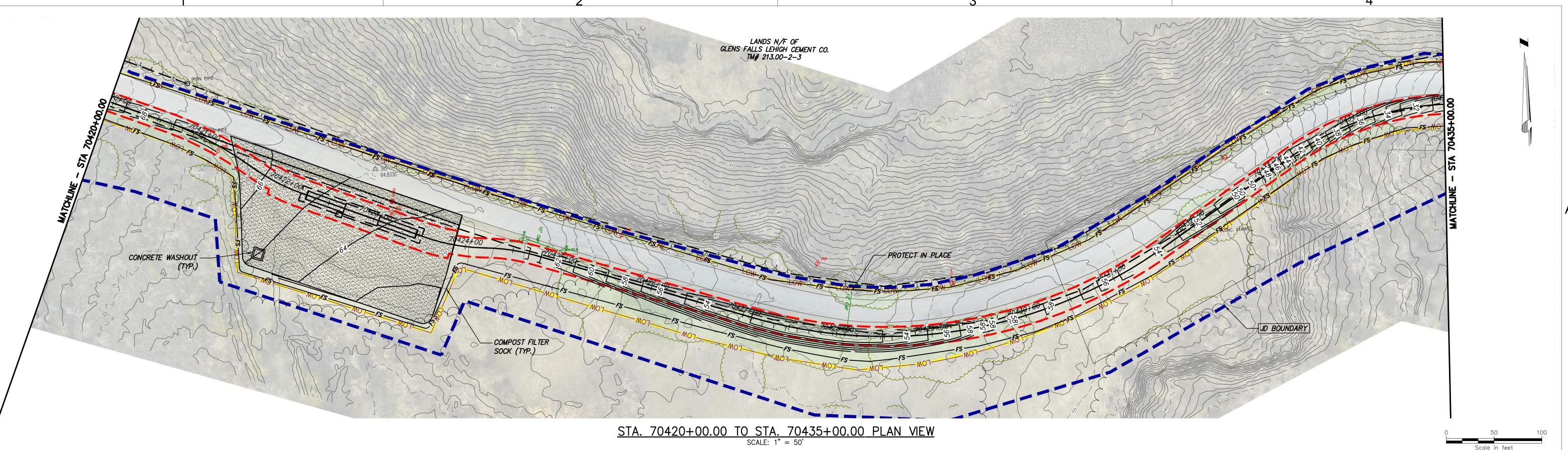






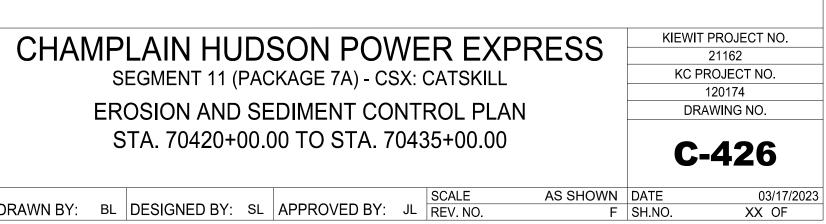
		-						(
	IT IS A VIOLATION OF LAW FOR ANY PERSON, UNLESS THEY ARE ACTING UNDER THE DIRECTION OF A LICENSED PROFESSIONAL ENGINEER, ARCHITECT, LANDSCAPE ARCHITECT OR LAND SURVEYOR TO ALTER AN ITEM IN ANY WAY. IF AN ITEM BEARING THE STAMP OF A LICENSED PROFESSIONAL IS ALTERED, THE ALTERING ENGINEER, ARCHITECT, LANDSCAPE ARCHITECT OR LAND SURVEYOR SHALL STAMP THE DOCUMENT AND INCLUDE THE NOTATION "ALTERED BY" FOLLOWED BY THEIR SIGNATURE, THE DATE OF SUCH ALTERATION, AND A SPECIFIC DESCRIPTION OF THE ALTERATION.	-	F	03/17/2023	FINAL SUBMISSION	BL	JL	
			Е	01/24/2023	DRAFT FINAL SUBMISSION	RB	JL]
			D	11/16/2022	PRELIMINARY DRAFT FINAL SUBMISSION	RB	JL	
			С	04/29/2022	60% DESIGN SUBMISSION	RB	JL	
			В	03/22/2022	PRELIMINARY DESIGN DEVELOPMENT	BV	TK	
			А	02/14/2022	PRELIMINARY PROGRESS	BV	TK	
			No.	DATE	SUBMITTAL / REVISION DESCRIPTION	DB	APP	DRA

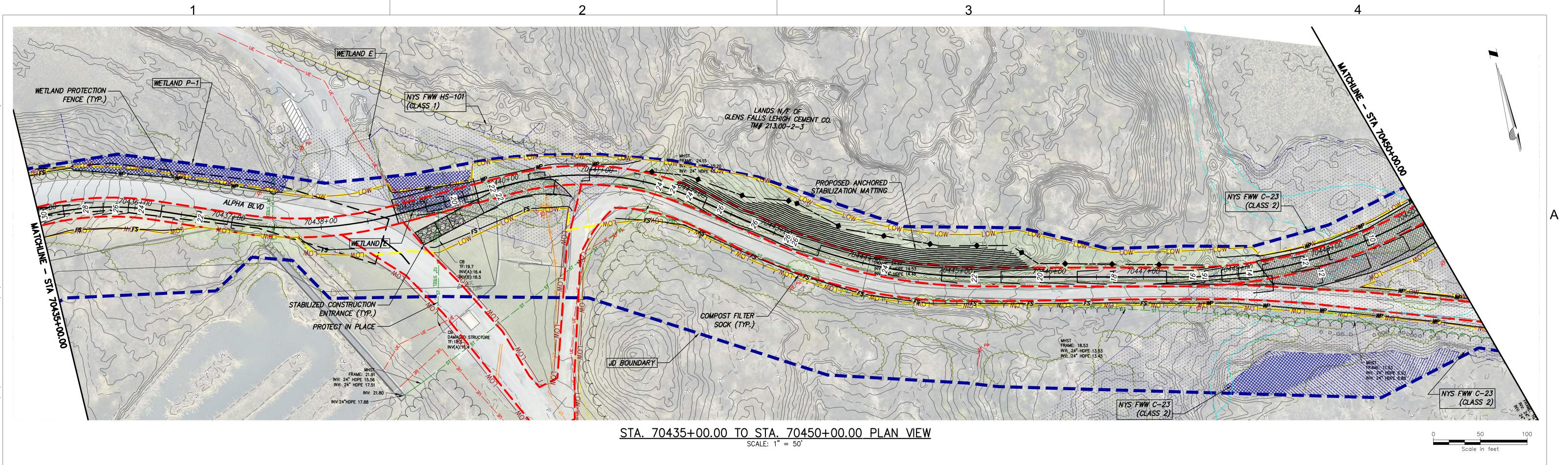






								(
	IT IS A VIOLATION OF LAW FOR ANY PERSON, UNLESS THEY ARE ACTING UNDER THE DIRECTION OF A LICENSED PROFESSIONAL ENGINEER, ARCHITECT, LANDSCAPE ARCHITECT OR LAND SURVEYOR TO ALTER AN ITEM IN ANY WAY. IF AN ITEM BEARING THE STAMP OF A LICENSED PROFESSIONAL IS ALTERED, THE ALTERING ENGINEER, ARCHITECT, LANDSCAPE ARCHITECT OR LAND SURVEYOR SHALL STAMP THE DOCUMENT AND INCLUDE THE NOTATION "ALTERED BY" FOLLOWED BY THEIR SIGNATURE, THE DATE OF SUCH ALTERATION, AND A SPECIFIC DESCRIPTION OF THE ALTERATION.		F	03/17/2023	FINAL SUBMISSION	BL	JL	
			Е	01/24/2023	DRAFT FINAL SUBMISSION	RB	JL]
			D	11/16/2022	PRELIMINARY DRAFT FINAL SUBMISSION	RB	JL	
			С	04/29/2022	60% DESIGN SUBMISSION	RB	JL]
			В	03/22/2022	PRELIMINARY DESIGN DEVELOPMENT	BV	TK	
			А	02/14/2022	PRELIMINARY PROGRESS	BV	TK	
			No.	DATE	SUBMITTAL / REVISION DESCRIPTION	DB	APP	DRA



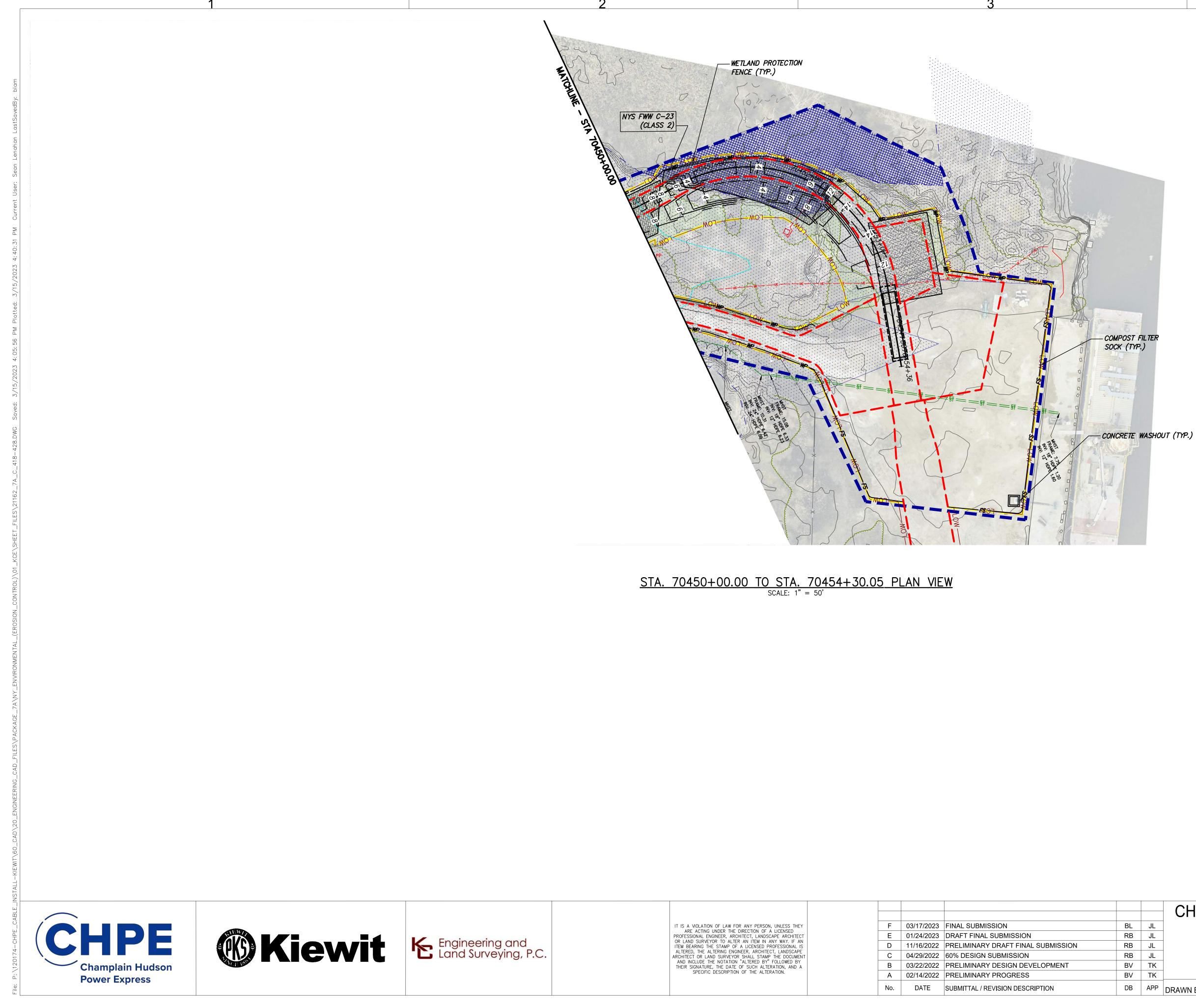






							(
IT IS A VIOLATION OF LAW FOR ANY PERSON, UNLESS THEY ARE ACTING UNDER THE DIRECTION OF A LICENSED PROFESSIONAL ENGINEER, ARCHITECT, LANDSCAPE ARCHITECT OR LAND SURVEYOR TO ALTER AN ITEM IN ANY WAY. IF AN ITEM BEARING THE STAMP OF A LICENSED PROFESSIONAL IS ALTERED, THE ALTERING ENGINEER, ARCHITECT, LANDSCAPE ARCHITECT OR LAND SURVEYOR SHALL STAMP THE DOCUMENT AND INCLUDE THE NOTATION "ALTERED BY" FOLLOWED BY THEIR SIGNATURE, THE DATE OF SUCH ALTERATION, AND A SPECIFIC DESCRIPTION OF THE ALTERATION.	,	F	03/17/2023	FINAL SUBMISSION	BL	JL	1
		E	01/24/2023	DRAFT FINAL SUBMISSION	RB	JL	1
		D	11/16/2022	PRELIMINARY DRAFT FINAL SUBMISSION	RB	JL	1
		С	04/29/2022	60% DESIGN SUBMISSION	RB	JL	1
		В	03/22/2022	PRELIMINARY DESIGN DEVELOPMENT	BV	TK	1
		Α	02/14/2022	PRELIMINARY PROGRESS	BV	TK	1
		No.	DATE	SUBMITTAL / REVISION DESCRIPTION	DB	APP	DRA

CHAMPLAIN HUDSON POWER EXPRESS	KIEWIT PROJECT NO.
CHAINFLAIN HUDSUN PUWER EAFRESS	21162
SEGMENT 11 (PACKAGE 7A) - CSX: CATSKILL	KC PROJECT NO.
	120174
EROSION AND SEDIMENT CONTROL PLAN	DRAWING NO.
STA. 70435+00.00 TO STA. 70450+00.00	C-427
SCALE AS SHOWN	DATE 03/17/2023
RAWN BY: BL DESIGNED BY: SL APPROVED BY: JL REV. NO. F	SH.NO. XX OF

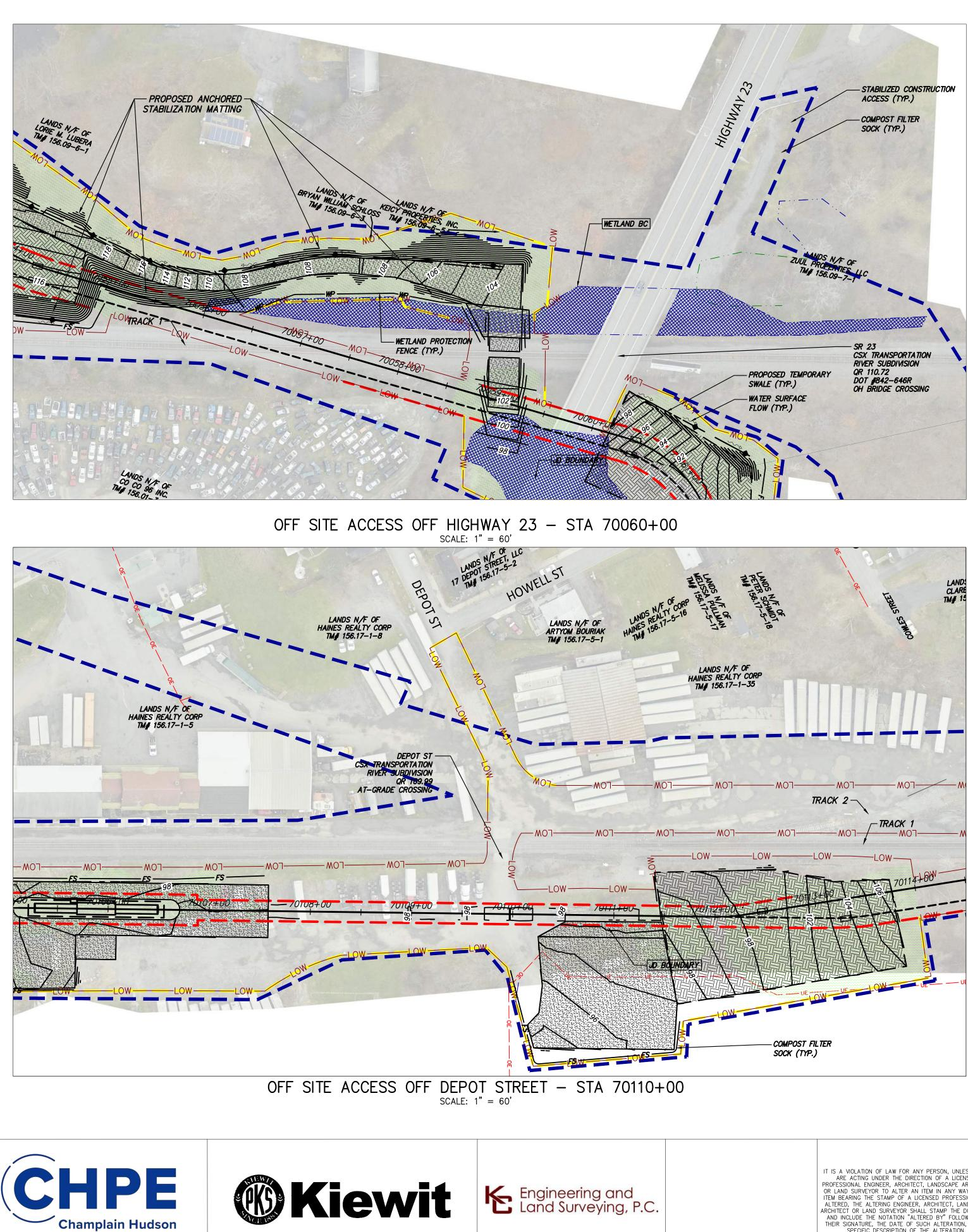


								'
	IT IS A VIOLATION OF LAW FOR ANY PERSON, UNLESS THEY ARE ACTING UNDER THE DIRECTION OF A LICENSED PROFESSIONAL ENGINEER, ARCHITECT, LANDSCAPE ARCHITECT OR LAND SURVEYOR TO ALTER AN ITEM IN ANY WAY. IF AN ITEM BEARING THE STAMP OF A LICENSED PROFESSIONAL IS ALTERED, THE ALTERING ENGINEER, ARCHITECT, LANDSCAPE ARCHITECT OR LAND SURVEYOR SHALL STAMP THE DOCUMENT AND INCLUDE THE NOTATION "ALTERED BY" FOLLOWED BY THEIR SIGNATURE, THE DATE OF SUCH ALTERATION, AND A SPECIFIC DESCRIPTION OF THE ALTERATION.		F	03/17/2023	FINAL SUBMISSION	BL	JL	
			Е	01/24/2023	DRAFT FINAL SUBMISSION	RB	JL	
			D	11/16/2022	PRELIMINARY DRAFT FINAL SUBMISSION	RB	JL	1
		_	С	04/29/2022	60% DESIGN SUBMISSION	RB	JL]
			В	03/22/2022	PRELIMINARY DESIGN DEVELOPMENT	BV	TK]
			А	02/14/2022	PRELIMINARY PROGRESS	BV	TK	
			No.	DATE	SUBMITTAL / REVISION DESCRIPTION	DB	APP	

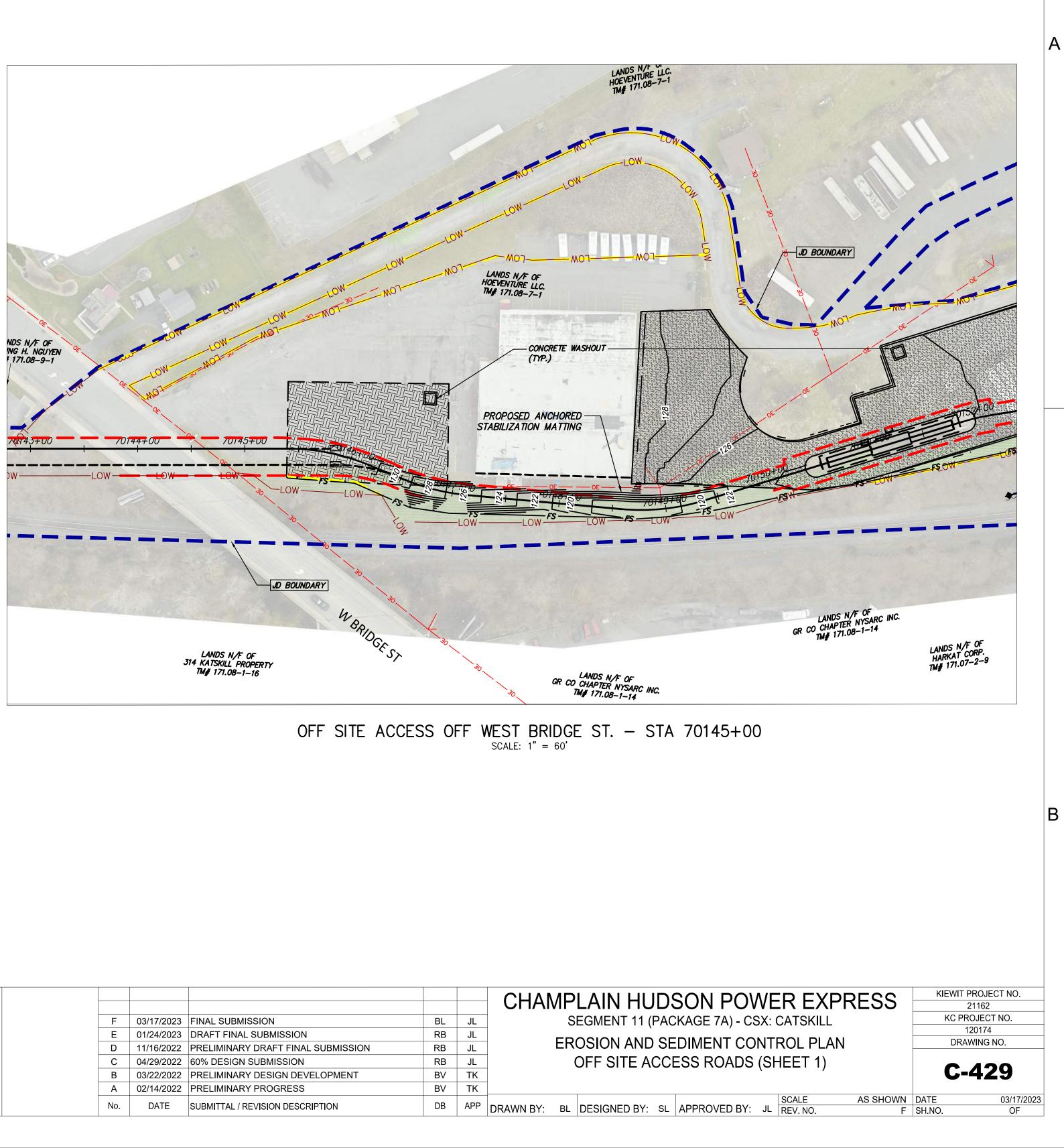
							PROJECT NO.	
CHAMPLAIN HUDSON POWER EXPRESS							21162	
SEGMENT 11 (PACKAGE 7A) - CSX: CATSKILL							ROJECT NO.	
				ONTONIEE		120174		
EROSION AND SEDIMENT CONTROL PLAN							DRAWING NO.	
_	C-	428						
		_		SCALE	AS SHOWN	DATE	03/17/2023	
DRAWN BY: BI		ED BY: SL	APPROVED BY: JL	REV. NO.	F	SH.NO.	XX OF	

100

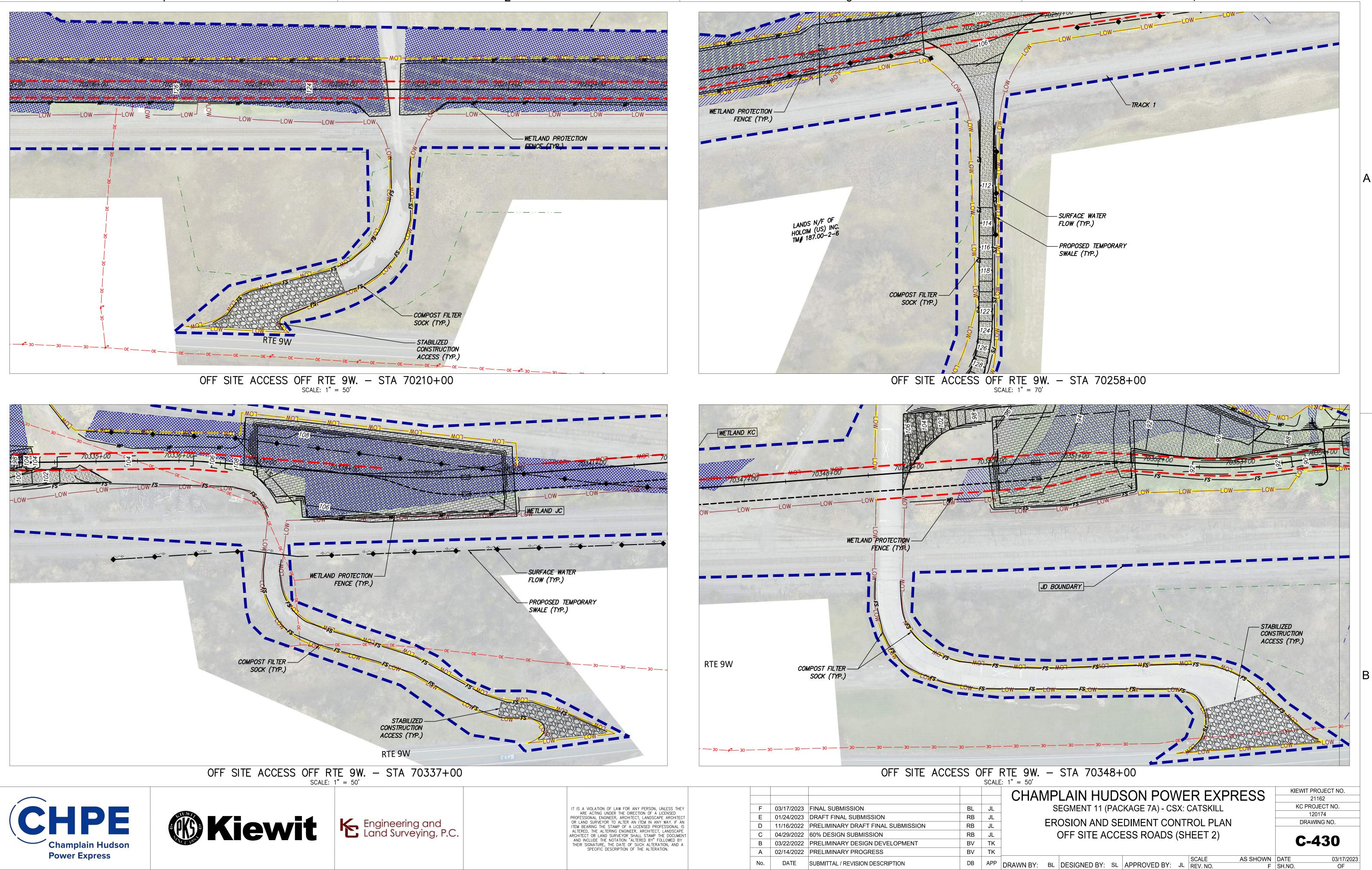


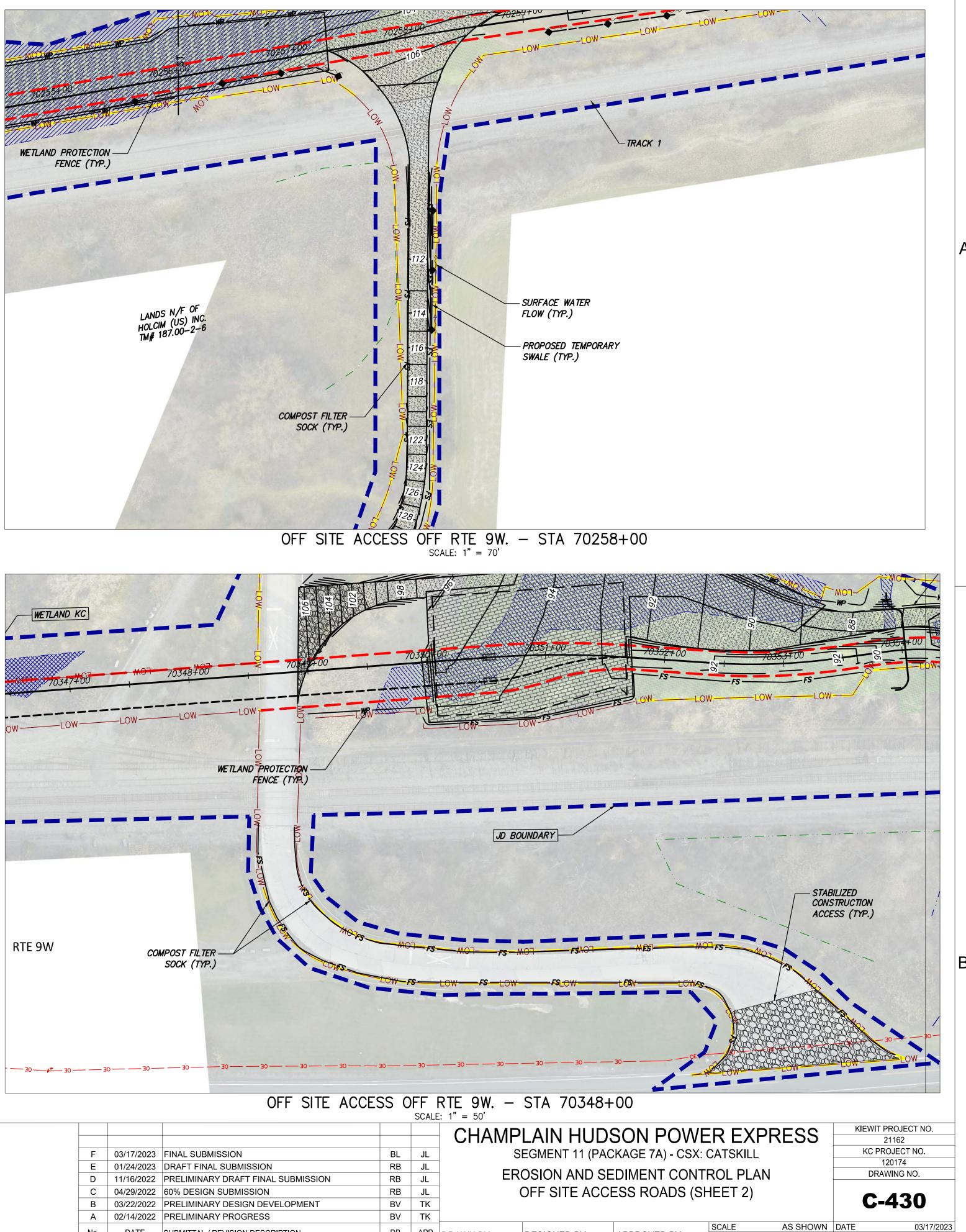


Power Express



							- (
	IT IS A VIOLATION OF LAW FOR ANY PERSON, UNLESS THEY	F	03/17/2023	FINAL SUBMISSION	BL	JL	1
ARE ACTING UNDER THE DIRECTION OF A LICENSED PROFESSIONAL ENGINEER, ARCHITECT, LANDSCAPE ARCHITECT	PROFESSIONAL ENGINEER, ARCHITECT, LANDSCAPE ARCHITECT	E	01/24/2023	DRAFT FINAL SUBMISSION	RB	JL	1
	OR LAND SURVEYOR TO ALTER AN ITEM IN ANY WAY. IF AN ITEM BEARING THE STAMP OF A LICENSED PROFESSIONAL IS ALTERED, THE ALTERING ENGINEER, ARCHITECT, LANDSCAPE ARCHITECT OR LAND SURVEYOR SHALL STAMP THE DOCUMENT	D	11/16/2022	PRELIMINARY DRAFT FINAL SUBMISSION	RB	JL	1
		С	04/29/2022	60% DESIGN SUBMISSION	RB	JL	1
	AND INCLUDE THE NOTATION "ALTERED BY" FOLLOWED BY THEIR SIGNATURE, THE DATE OF SUCH ALTERATION, AND A	В	03/22/2022	PRELIMINARY DESIGN DEVELOPMENT	BV	TK]
	SPECIFIC DESCRIPTION OF THE ALTERATION.	Α	02/14/2022	PRELIMINARY PROGRESS	BV	TK	1
		No.	DATE	SUBMITTAL / REVISION DESCRIPTION	DB	APP	DRA





						JUALL	-
							<u>с</u>
	IT IS A VIOLATION OF LAW FOR ANY PERSON, UNLESS THEY ARE ACTING UNDER THE DIRECTION OF A LICENSED PROFESSIONAL ENGINEER, ARCHITECT, LANDSCAPE ARCHITECT OR LAND SURVEYOR TO ALTER AN ITEM IN ANY WAY. IF AN ITEM BEARING THE STAMP OF A LICENSED PROFESSIONAL IS ALTERED, THE ALTERING ENGINEER, ARCHITECT, LANDSCAPE ARCHITECT OR LAND SURVEYOR SHALL STAMP THE DOCUMENT AND INCLUDE THE NOTATION "ALTERED BY" FOLLOWED BY THEIR SIGNATURE, THE DATE OF SUCH ALTERATION, AND A SPECIFIC DESCRIPTION OF THE ALTERATION.						
		F	03/17/2023	FINAL SUBMISSION	BL	JL	
		E	E 01/24/2023	DRAFT FINAL SUBMISSION	RB	JL	
		D) 11/16/2022	PRELIMINARY DRAFT FINAL SUBMISSION	RB	JL	
		C	04/29/2022	60% DESIGN SUBMISSION	RB	JL	
		В	3 03/22/2022	PRELIMINARY DESIGN DEVELOPMENT	BV	ΤK	
		A	A 02/14/2022	PRELIMINARY PROGRESS	BV	ΤK	
		No	o. DATE	SUBMITTAL / REVISION DESCRIPTION	DB	APP	DRAV

