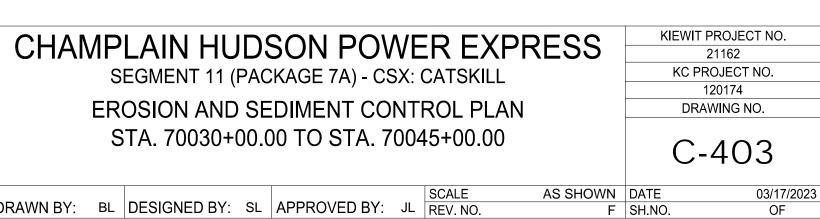


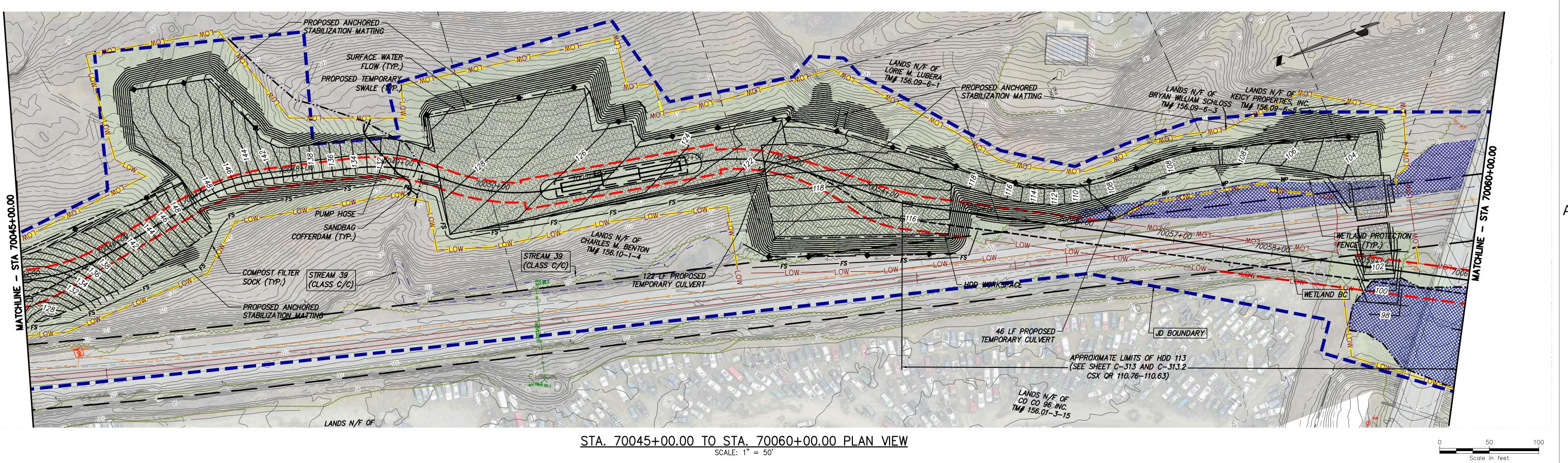






						(
IT IS A VIOLATION OF LAW FOR ANY PERSON, UNLESS THEY	F	03/17/2023	FINAL SUBMISSION	BL	JL	
ARE ACTING UNDER THE DIRECTION OF A LICENSED PROFESSIONAL ENGINEER, ARCHITECT, LANDSCAPE ARCHITECT	Е	01/24/2023	DRAFT FINAL SUBMISSION	RB	JL	1
OR LAND SURVEYOR TO ALTER AN ITEM IN ANY WAY. IF AN ITEM BEARING THE STAMP OF A LICENSED PROFESSIONAL IS	D	11/16/2022	PRELIMINARY DRAFT FINAL SUBMISSION	RB	JL]
ALTERED, THE ALTERING ENGINEER, ARCHITECT, LANDSCAPE ARCHITECT OR LAND SURVEYOR SHALL STAMP THE DOCUMEN	С	04/29/2022	60% DESIGN SUBMISSION	RB	JL]
AND INCLUDE THE NOTATION "ALTERED BY" FOLLOWED BY THEIR SIGNATURE, THE DATE OF SUCH ALTERATION, AND A	В	03/22/2022	PRELIMINARY DESIGN DEVELOPMENT	BV	TK	
SPECIFIC DESCRIPTION OF THE ALTERATION.	А	02/14/2022	PRELIMINARY PROGRESS	BV	TK	
	No.	DATE	SUBMITTAL / REVISION DESCRIPTION	DB	APP	DRA





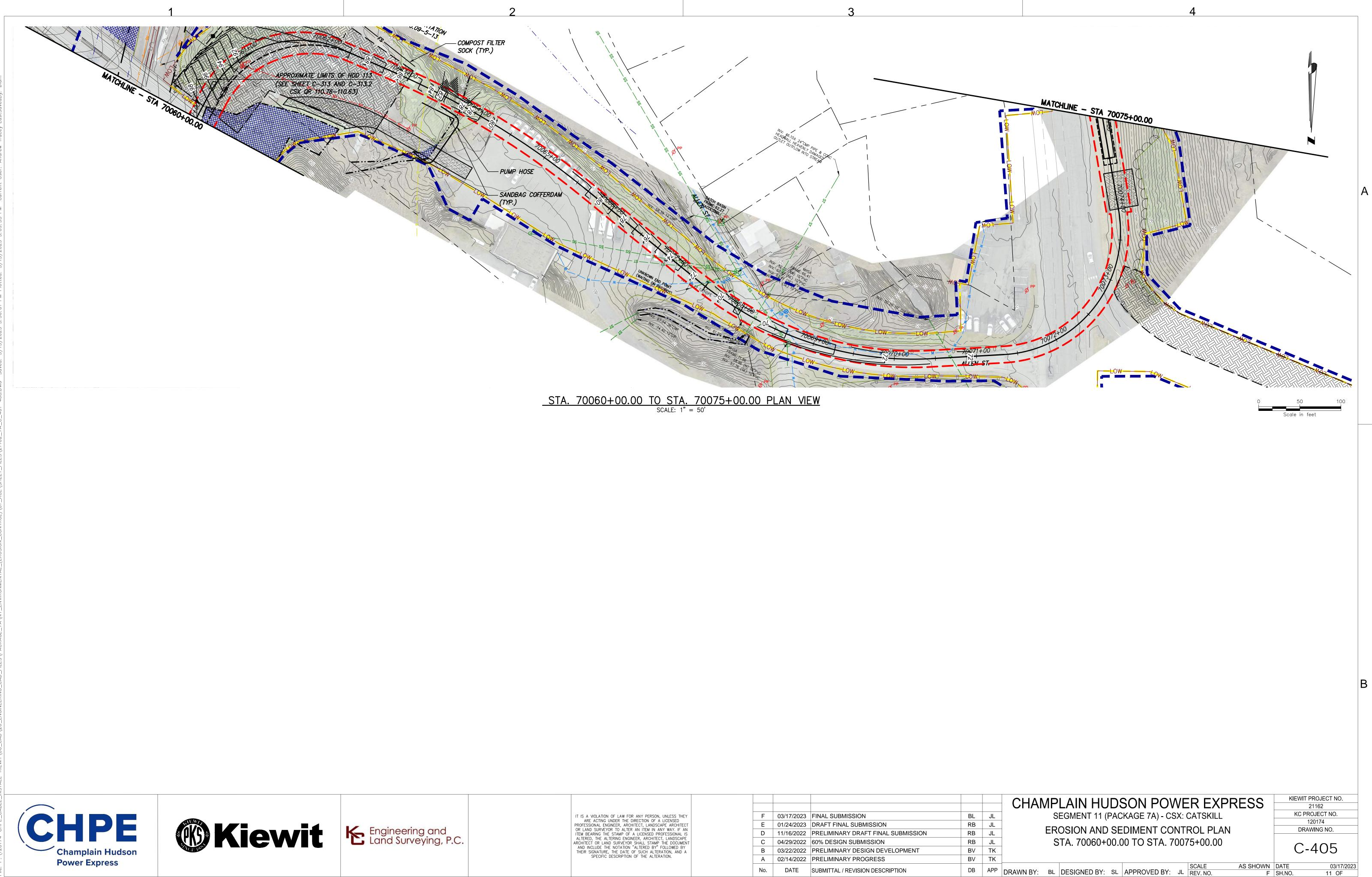






	-						_ (
							\
IT IS A VIOLATION OF LAW FOR ANY PERSON, UNLESS THEY		F	03/17/2023	FINAL SUBMISSION	BL	JL	
ARE ACTING UNDER THE DIRECTION OF A LICENSED PROFESSIONAL ENGINEER, ARCHITECT, LANDSCAPE ARCHITECT		Е	01/24/2023	DRAFT FINAL SUBMISSION	RB	JL]
OR LAND SURVEYOR TO ALTER AN ITEM IN ANY WAY. IF AN ITEM BEARING THE STAMP OF A LICENSED PROFESSIONAL IS		D	11/16/2022	PRELIMINARY DRAFT FINAL SUBMISSION	RB	JL	1
ALTERED, THE ALTERING ENGINEER, ARCHITECT, LANDSCAPE ARCHITECT OR LAND SURVEYOR SHALL STAMP THE DOCUMENT		С	04/29/2022	60% DESIGN SUBMISSION	RB	JL]
AND INCLUDE THE NOTATION "ALTERED BY" FOLLOWED BY THEIR SIGNATURE, THE DATE OF SUCH ALTERATION, AND A		В	03/22/2022	PRELIMINARY DESIGN DEVELOPMENT	BV	TK]
SPECIFIC DESCRIPTION OF THE ALTERATION.		А	02/14/2022	PRELIMINARY PROGRESS	BV	ТК	
		No.	DATE	SUBMITTAL / REVISION DESCRIPTION	DB	APP	

				SON POV				KIE'	WIT PROJEC	T NO.
				SON POV	VC		E00	21162		
	SEGMENT 11 (PACKAGE 7A) - CSX: CATSKILL									NO.
	ER	OSION AND	SE	DIMENT CO	NTI	ROL PLAN		DRAWING NO.		0.
	EROSION AND SEDIMENT CONTROL PLAN STA. 70045+00.00 TO STA. 70060+00.00									4
			0			SCALE	AS SHOWN	DATE		03/17/2023

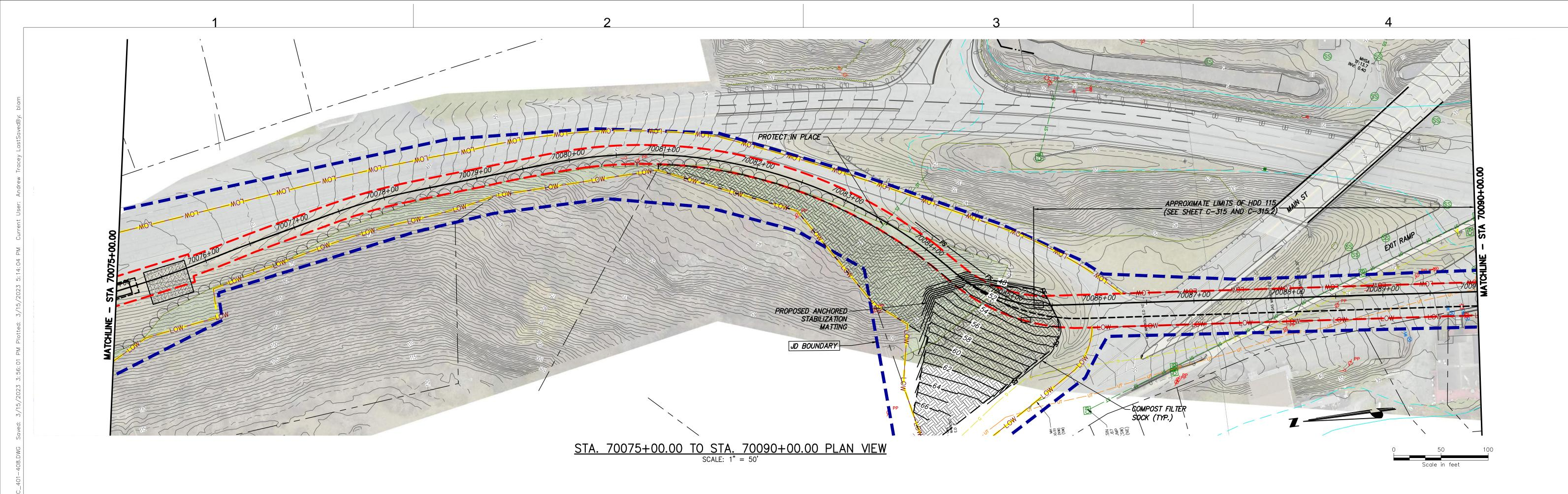






						(
IT IS A VIOLATION OF LAW FOR ANY PERSON, UNLESS THEY	F	03/17/2023	FINAL SUBMISSION	BL	JL	
ARE ACTING UNDER THE DIRECTION OF A LICENSED PROFESSIONAL ENGINEER, ARCHITECT, LANDSCAPE ARCHITECT	Е	01/24/2023	DRAFT FINAL SUBMISSION	RB	JL	
OR LAND SURVEYOR TO ALTER AN ITEM IN ANY WAY. IF AN ITEM BEARING THE STAMP OF A LICENSED PROFESSIONAL IS	D	11/16/2022	PRELIMINARY DRAFT FINAL SUBMISSION	RB	JL]
ALTERED, THE ALTERING ENGINEER, ARCHITECT, LANDSCAPE ARCHITECT OR LAND SURVEYOR SHALL STAMP THE DOCUMENT	С	04/29/2022	60% DESIGN SUBMISSION	RB	JL]
AND INCLUDE THE NOTATION "ALTERED BY" FOLLOWED BY THEIR SIGNATURE, THE DATE OF SUCH ALTERATION, AND A	В	03/22/2022	PRELIMINARY DESIGN DEVELOPMENT	BV	TK	1
SPECIFIC DESCRIPTION OF THE ALTERATION.	А	02/14/2022	PRELIMINARY PROGRESS	BV	TK	
	No.	DATE	SUBMITTAL / REVISION DESCRIPTION	DB	APP	DRA

СПУИ	١D			SON POV	∧/⊏			KIEWI	T PROJECT NO.		
					VL			21162			
	S	EGMENT 11 (KC PROJECT NO.							
	Ŭ								120174		
	ER	OSION AND	SE	DIMENT CO	NT	ROL PLAN		DRAWING NO.			
	EROSION AND SEDIMENT CONTROL PLAN STA. 70060+00.00 TO STA. 70075+00.00								-405		
				_		SCALE	AS SHOWN	DATE	03/17/2023		
RAWN BY: BL DESIGNED BY: SL APPROVED BY: JL REV. NO. F S					SH.NO.	11 OF					



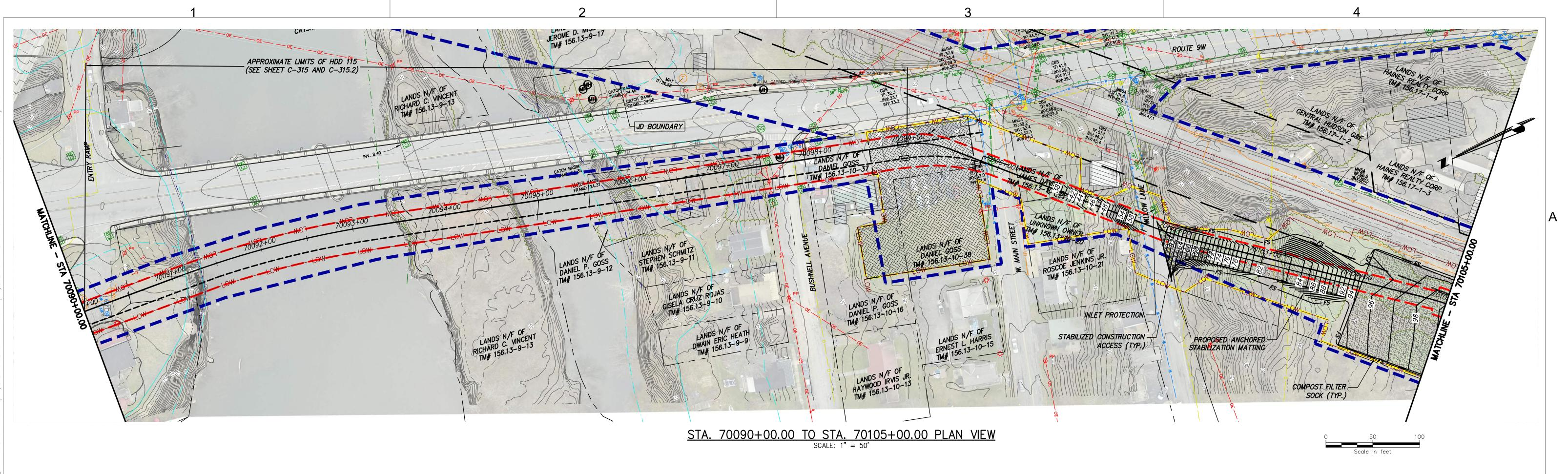
CHPE Champlain Hudson Power Express






							ſ
							L
	OF LAW FOR ANY PERSON, UNLESS THEY	F	03/17/2023	FINAL SUBMISSION	BL	JL	1
PROFESSIONAL ENG	UNDER THE DIRECTION OF A LICENSED GINEER, ARCHITECT, LANDSCAPE ARCHITECT	Е	01/24/2023	DRAFT FINAL SUBMISSION	RB	JL	1
ITEM BEARING THE	OR TO ALTER AN ITEM IN ANY WAY. IF AN E STAMP OF A LICENSED PROFESSIONAL IS	D	11/16/2022	PRELIMINARY DRAFT FINAL SUBMISSION	RB	JL	1
ARCHITECT OR LAN	TERING ENGINEER, ARCHITECT, LANDSCAPE D SURVEYOR SHALL STAMP THE DOCUMENT	С	04/29/2022	60% DESIGN SUBMISSION	RB	JL	1
	E NOTATION "ALTERED BY" FOLLOWED BY , THE DATE OF SUCH ALTERATION, AND A	В	03/22/2022	PRELIMINARY DESIGN DEVELOPMENT	BV	ТК	1
SPECIFIC	DESCRIPTION OF THE ALTERATION.	А	02/14/2022	PRELIMINARY PROGRESS	BV	TK	1
		No.	DATE	SUBMITTAL / REVISION DESCRIPTION	DB	APP	DRA

KIEWIT PROJECT NO. CHAMPLAIN HUDSON POWER EXPRESS 21162 SEGMENT 11 (PACKAGE 7A) - CSX: CATSKILL KC PROJECT NO. 120174 EROSION AND SEDIMENT CONTROL PLAN DRAWING NO. STA. 70075+00.00 TO STA. 70090+00.00 C-405.1 RAWN BY: BL DESIGNED BY: SL APPROVED BY: JL SCALE REV. NO. AS SHOWN DATE F SH.NO. 03/17/2023 OF









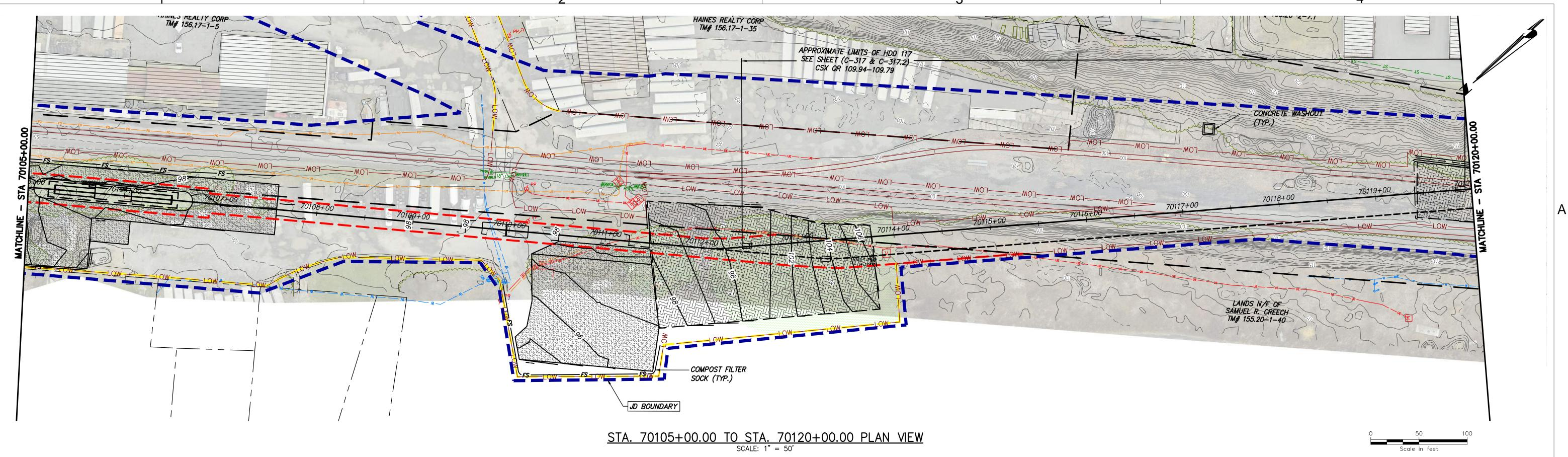
						CHAMPLAIN HUDSON POWER EXI
IT IS A VIOLATION OF LAW FOR ANY PERSON, UNLESS THEY	F	03/17/2023	FINAL SUBMISSION	BL	JL	SEGMENT 11 (PACKAGE 7A) - CSX: CATSKILL
ARE ACTING UNDER THE DIRECTION OF A LICENSED PROFESSIONAL ENGINEER, ARCHITECT, LANDSCAPE ARCHITECT		01/24/2023	DRAFT FINAL SUBMISSION	RB	JL	
OR LAND SURVEYOR TO ALTER AN ITEM IN ANY WAY. IF AN ITEM BEARING THE STAMP OF A LICENSED PROFESSIONAL IS ALTERED, THE ALTERING ENGINEER, ARCHITECT, LANDSCAPE	D	11/16/2022	PRELIMINARY DRAFT FINAL SUBMISSION	RB	JL	EROSION AND SEDIMENT CONTROL PLA
ARCHITECT OR LAND SURVEYOR SHALL STAMP THE DOCUMENT	С	04/29/2022	60% DESIGN SUBMISSION	RB	JL	STA. 70090+00.00 TO STA. 70105+00.00
AND INCLUDE THE NOTATION "ALTERED BY" FOLLOWED BY THEIR SIGNATURE, THE DATE OF SUCH ALTERATION, AND A	В	03/22/2022	PRELIMINARY DESIGN DEVELOPMENT	BV	ΤK	
SPECIFIC DESCRIPTION OF THE ALTERATION.	A	02/14/2022	PRELIMINARY PROGRESS	BV	ΤK	
	No.	DATE	SUBMITTAL / REVISION DESCRIPTION	DB	APP	DRAWN BY: BL DESIGNED BY: SL APPROVED BY: JL SCALE REV. NO.

KIEWIT PROJECT NO. CHAMPLAIN HUDSON POWER EXPRESS 21162 SEGMENT 11 (PACKAGE 7A) - CSX: CATSKILL KC PROJECT NO. 120174 EROSION AND SEDIMENT CONTROL PLAN DRAWING NO. STA. 70090+00.00 TO STA. 70105+00.00 **C-406**

AS SHOWN DATE F SH.NO.

B

03/17/2023 OF



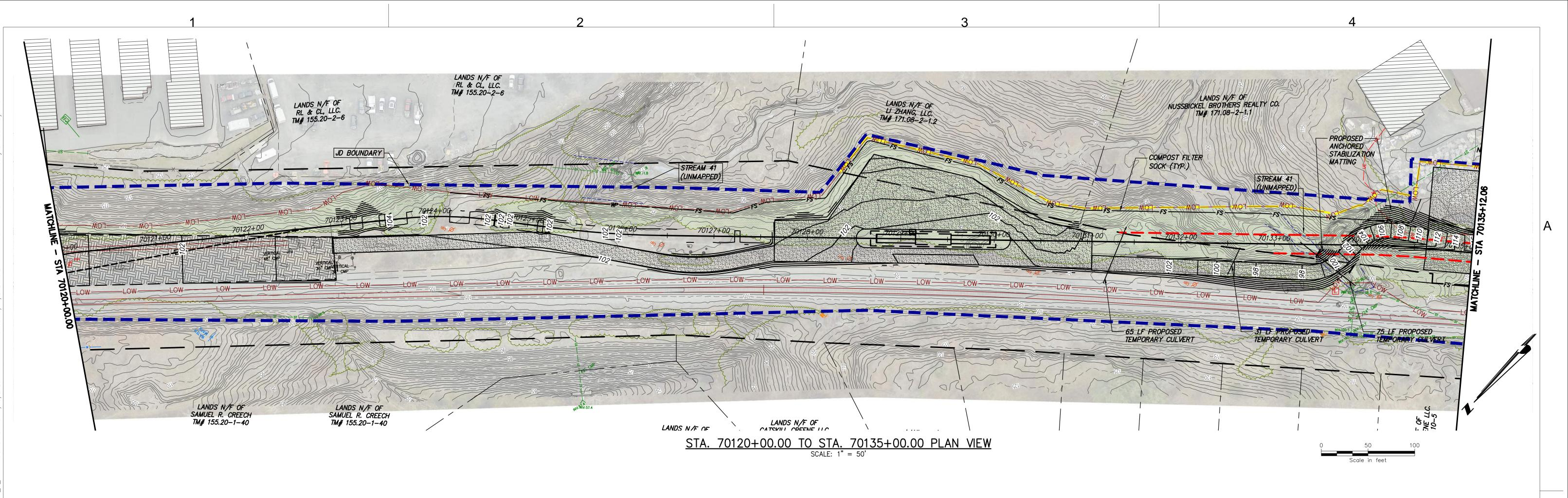






						(
						\
IT IS A VIOLATION OF LAW FOR ANY PERSON, UNLESS THEY	F	03/17/2023	FINAL SUBMISSION	BL	JL	
ARE ACTING UNDER THE DIRECTION OF A LICENSED PROFESSIONAL ENGINEER, ARCHITECT, LANDSCAPE ARCHITECT	Е	01/24/2023	DRAFT FINAL SUBMISSION	RB	JL	
OR LAND SURVEYOR TO ALTER AN ITEM IN ANY WAY. IF AN ITEM BEARING THE STAMP OF A LICENSED PROFESSIONAL IS	D	11/16/2022	PRELIMINARY DRAFT FINAL SUBMISSION	RB	JL]
ALTERED, THE ALTERING ENGINEER, ARCHITECT, LANDSCAPE ARCHITECT OR LAND SURVEYOR SHALL STAMP THE DOCUMENT	С	04/29/2022	60% DESIGN SUBMISSION	RB	JL	
AND INCLUDE THE NOTATION "ALTERED BY" FOLLOWED BY THEIR SIGNATURE, THE DATE OF SUCH ALTERATION, AND A	В	03/22/2022	PRELIMINARY DESIGN DEVELOPMENT	BV	TK	
SPECIFIC DESCRIPTION OF THE ALTERATION.	А	02/14/2022	PRELIMINARY PROGRESS	BV	TK	
	No.	DATE	SUBMITTAL / REVISION DESCRIPTION	DB	APP	

				SON POV				KIEWIT PROJECT NO.			
			し		VL			21162			
	SEGMENT 11 (PACKAGE 7A) - CSX: CATSKILL								OJECT NO.		
	OLOMENT IT (I AORAOL IA) - OOA. OATORIEL								20174		
	ER	OSION AND	SE	DIMENT CON	NΤΙ	ROL PLAN		DRAWING NO.			
	EROSION AND SEDIMENT CONTROL PLAN STA. 70105+00.00 TO STA. 70120+00.00								407		
						SCALE	AS SHOWN	DATE	03/17/2023		
RAWN BY:	BL	DESIGNED BY:	SL	APPROVED BY:	JL	REV NO	F	SH NO	OF		



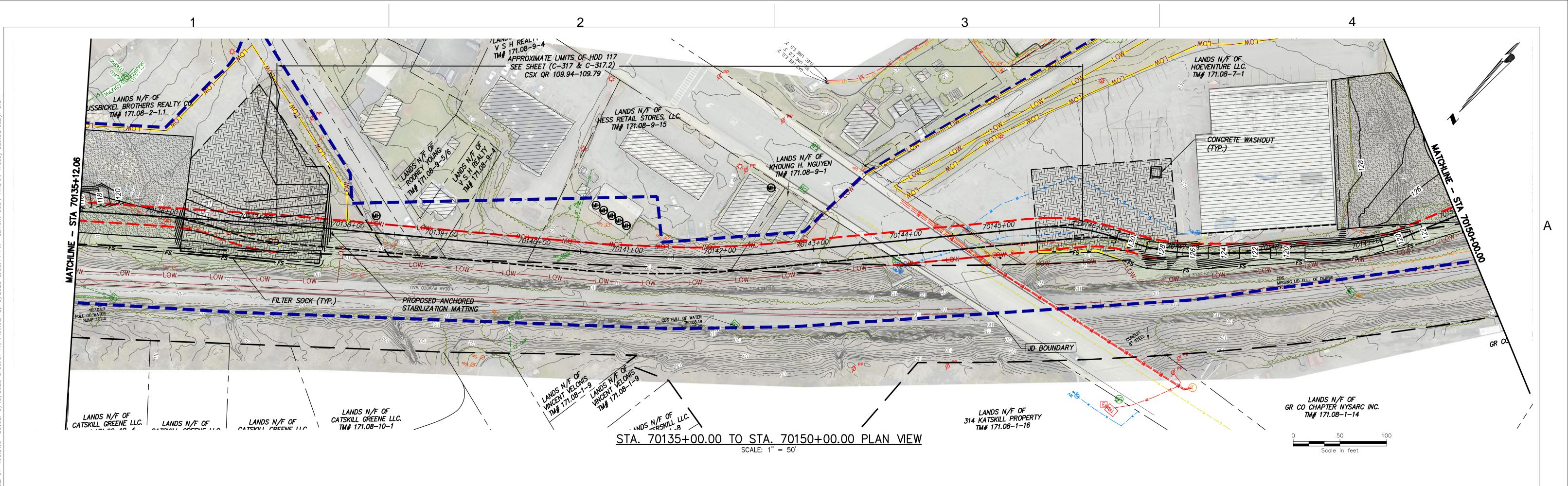






						ſ
IT IS A VIOLATION OF LAW FOR ANY PERSON, UNLESS THEY	F	03/17/2023	FINAL SUBMISSION	BL	JL	1
ARE ACTING UNDER THE DIRECTION OF A LICENSED PROFESSIONAL ENGINEER, ARCHITECT, LANDSCAPE ARCHITECT	Е	01/24/2023	DRAFT FINAL SUBMISSION	RB	JL	1
OR LAND SURVEYOR TO ALTER AN ITEM IN ANY WAY. IF AN ITEM BEARING THE STAMP OF A LICENSED PROFESSIONAL IS	D	11/16/2022	PRELIMINARY DRAFT FINAL SUBMISSION	RB	JL	1
ALTERED, THE ALTERING ENGINEER, ARCHITECT, LANDSCAPE ARCHITECT OR LAND SURVEYOR SHALL STAMP THE DOCUMENT	С	04/29/2022	60% DESIGN SUBMISSION	RB	JL	1
AND INCLUDE THE NOTATION "ALTERED BY" FOLLOWED BY THEIR SIGNATURE, THE DATE OF SUCH ALTERATION, AND A	В	03/22/2022	PRELIMINARY DESIGN DEVELOPMENT	BV	TK]
SPECIFIC DESCRIPTION OF THE ALTERATION.	А	02/14/2022	PRELIMINARY PROGRESS	BV	TK	
	No.	DATE	SUBMITTAL / REVISION DESCRIPTION	DB	APP	DRA

	וח						KIEWIT P	ROJECT NO.
	CHAMPLAIN HUDSON POWER EXPRESS							1162
SEGMENT 11 (PACKAGE 7A) - CSX: CATSKILL								DJECT NO.
								20174
E	EROSION AND SEDIMENT CONTROL PLAN							VING NO.
	STA. 70120+00.00 TO STA. 70135+00.00							07.1
				_	SCALE	AS SHOWN	DATE	03/17/2023
RAWN BY: E	ЗL	DESIGNED BY:	SL	APPROVED BY: JL	REV. NO.	F	SH.NO.	OF

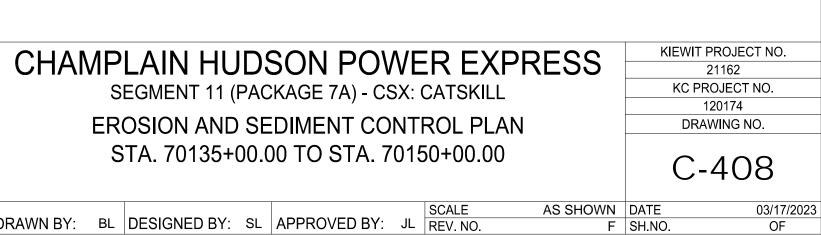


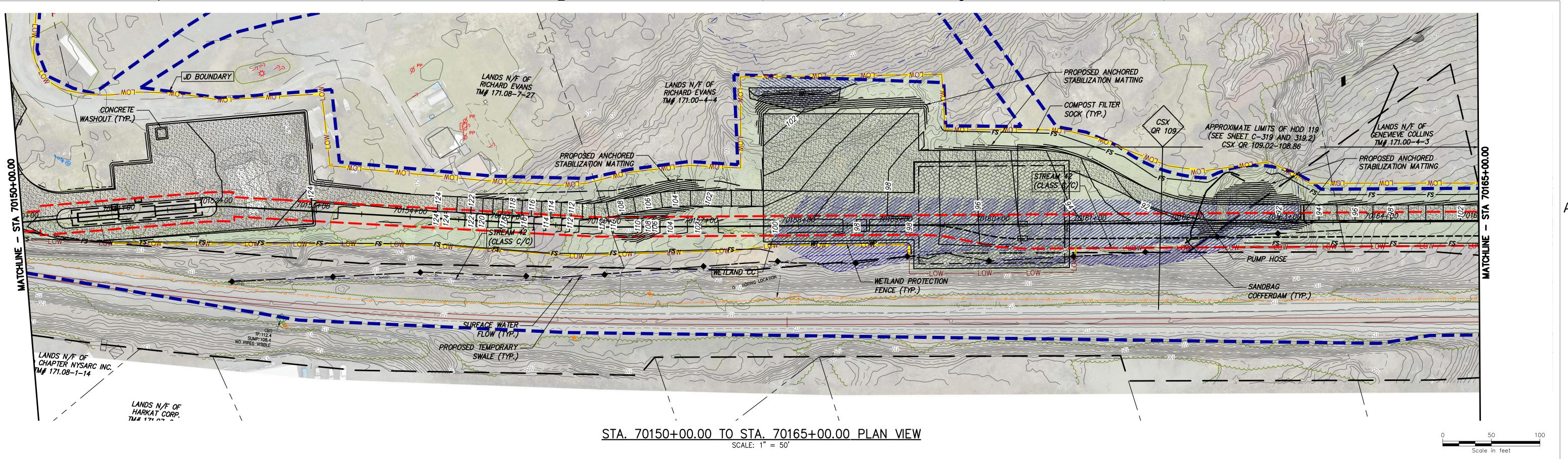






	-						- C
IT IS A VIOLATION OF LAW FOR ANY PERSON. UNLESS THEY	_	F	03/17/2023	FINAL SUBMISSION	BL	JL	
ARE ACTING UNDER THE DIRECTION OF A LICENSED PROFESSIONAL ENGINEER, ARCHITECT, LANDSCAPE ARCHITECT	-	E	01/24/2023	DRAFT FINAL SUBMISSION	RB	JL	-
OR LAND SURVEYOR TO ALTER AN ITEM IN ANY WAY. IF AN ITEM BEARING THE STAMP OF A LICENSED PROFESSIONAL IS		D	11/16/2022	PRELIMINARY DRAFT FINAL SUBMISSION	RB	JL	1
ALTERED, THE ALTERING ENGINEER, ARCHITECT, LANDSCAPE ARCHITECT OR LAND SURVEYOR SHALL STAMP THE DOCUMENT		С	04/29/2022	60% DESIGN SUBMISSION	RB	JL	1
AND INCLUDE THE NOTATION "ALTERED BY" FOLLOWED BY THEIR SIGNATURE, THE DATE OF SUCH ALTERATION, AND A		В	03/22/2022	PRELIMINARY DESIGN DEVELOPMENT	BV	ТК	1
SPECIFIC DESCRIPTION OF THE ALTERATION.		А	02/14/2022	PRELIMINARY PROGRESS	BV	ТК	
		No.	DATE	SUBMITTAL / REVISION DESCRIPTION	DB	APP	DRA



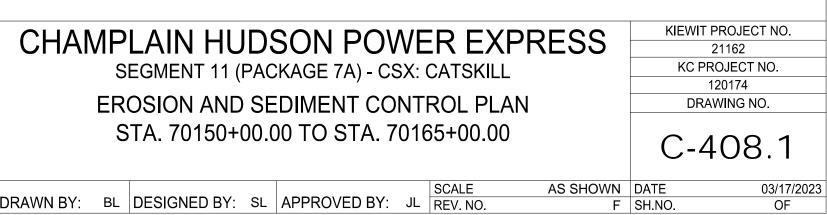


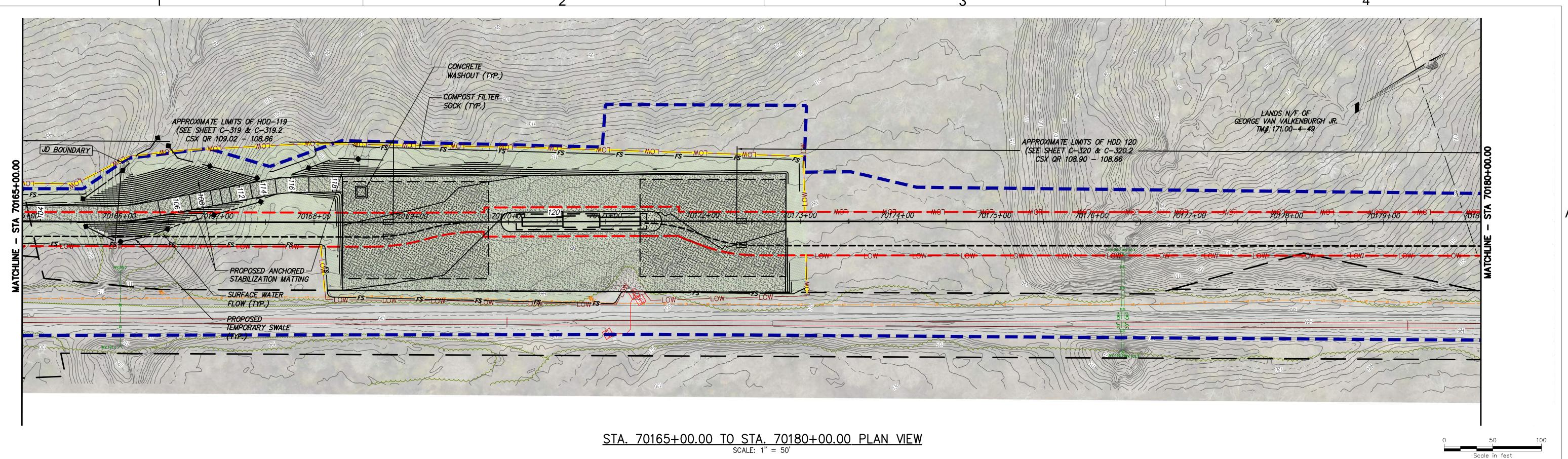






							(
							(
	IT IS A VIOLATION OF LAW FOR ANY PERSON, UNLESS THEY ARE ACTING UNDER THE DIRECTION OF A LICENSED	F	03/17/2023	FINAL SUBMISSION	BL	JL	1
	PROFESSIONAL ENGINEER, ARCHITECT, LANDSCAPE ARCHITECT OR LAND SURVEYOR TO ALTER AN ITEM IN ANY WAY, IF AN	E	01/24/2023	DRAFT FINAL SUBMISSION	RB	JL	1
ITEM BEARING THE STAMP OF A LICENSED PROFESSIONAL IS	D	11/16/2022	PRELIMINARY DRAFT FINAL SUBMISSION	RB	JL	1	
	ALTERED, THE ALTERING ENGINEER, ARCHITECT, LANDSCAPE ARCHITECT OR LAND SURVEYOR SHALL STAMP THE DOCUMENT	С	04/29/2022	60% DESIGN SUBMISSION	RB	JL	1
AND INCLUDE THE NOTATION "ALTERED BY" FOLLOWED BY THEIR SIGNATURE, THE DATE OF SUCH ALTERATION, AND A	В	03/22/2022	PRELIMINARY DESIGN DEVELOPMENT	BV	TK	1	
	SPECIFIC DESCRIPTION OF THE ALTERATION.	Α	02/14/2022	PRELIMINARY PROGRESS	BV	TK	
		No.	DATE	SUBMITTAL / REVISION DESCRIPTION	DB	APP	DRA



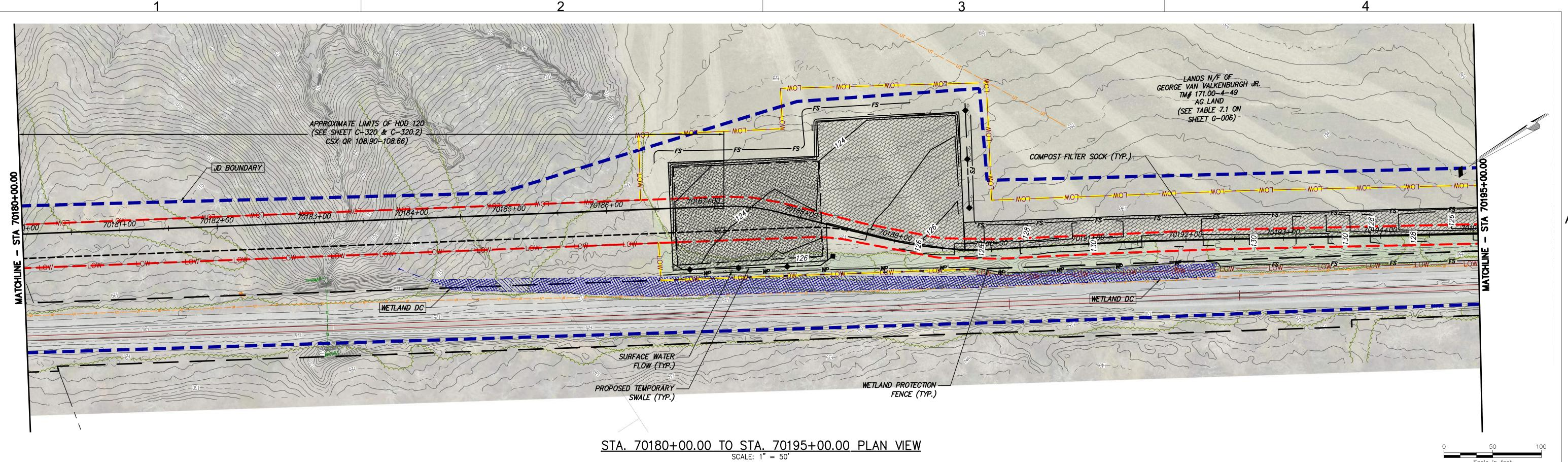






IT IS A VIOLATION OF LAW FOR ANY PERSON, UNLESS THEY ARE ACTING UNDER THE DIRECTION OF A LICENSED PROFESSIONAL ENGINEER, ARCHITECT, LANDSCAPE ARCHITECT DROFESSIONAL ENGINEER, ARCHITECT, LANDSCAPE ARCHITECT	F	03/17/2023	FINAL SUBMISSION	BL	JL		
	Е	01/24/2023	DRAFT FINAL SUBMISSION	RB	JL		
	OR LAND SURVEYOR TO ALTER AN ITEM IN ANY WAY. IF AN ITEM BEARING THE STAMP OF A LICENSED PROFESSIONAL IS	D	11/16/2022	PRELIMINARY DRAFT FINAL SUBMISSION	RB	JL	
ALTERED, THE ALTERING ENGINEER, ARCHITECT, LANDSCAPE ARCHITECT OR LAND SURVEYOR SHALL STAMP THE DOCUMENT AND INCLUDE THE NOTATION "ALTERED BY" FOLLOWED BY THEIR SIGNATURE, THE DATE OF SUCH ALTERATION, AND A SPECIFIC DESCRIPTION OF THE ALTERATION.	С	04/29/2022	60% DESIGN SUBMISSION	RB	JL		
	В	03/22/2022	PRELIMINARY DESIGN DEVELOPMENT	BV	ΤK		
	А	02/14/2022	PRELIMINARY PROGRESS	BV	ΤK		
		No.	DATE	SUBMITTAL / REVISION DESCRIPTION	DB	APP	DR

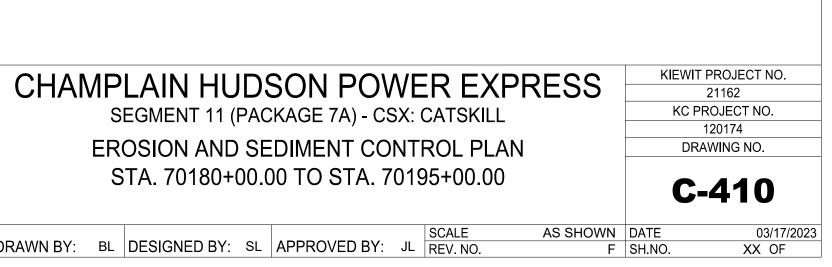
CHAMPLAIN HUDSON POWER EXPRESS	KIEWIT PROJECT NO.		
CHAMPLAIN HUDSUN PUWER EXPRESS	21162		
SEGMENT 11 (PACKAGE 7A) - CSX: CATSKILL	KC PROJECT NO.		
	120174		
EROSION AND SEDIMENT CONTROL PLAN	DRAWING NO.		
STA. 70165+00.00 TO STA. 70180+00.00	C-40)9	
SCALE AS SHOWN	DATE	03/17/2023	
DRAWN BY: BL DESIGNED BY: SL APPROVED BY: JL REV. NO. F	SH.NO.	XX OF	

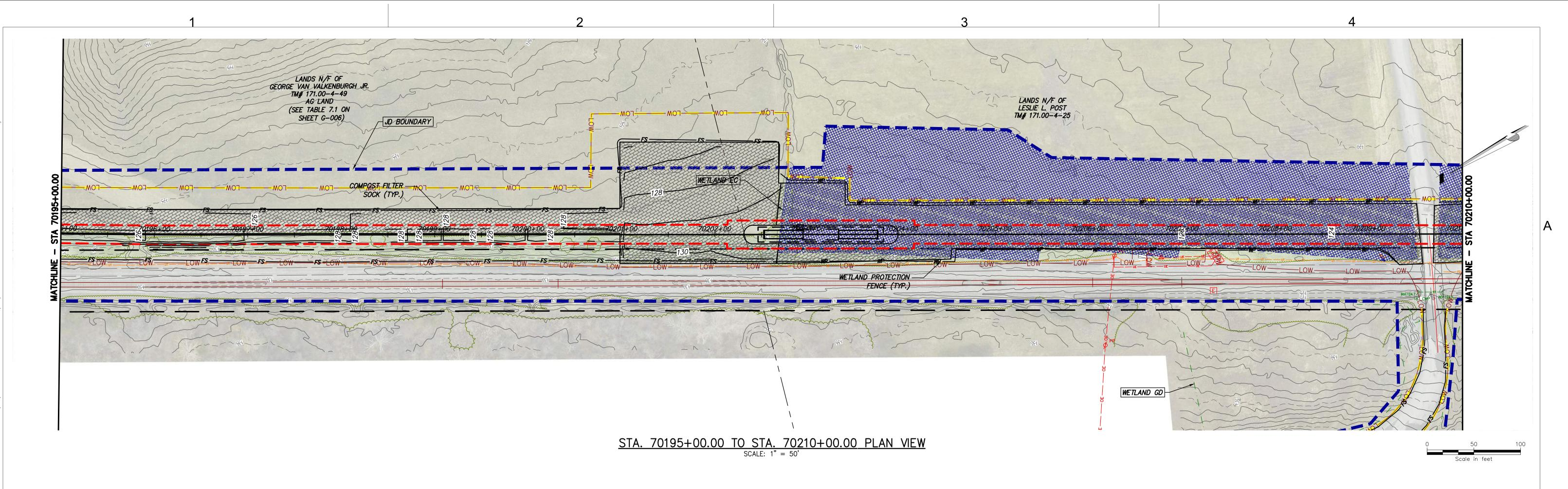






	IT IS A VIOLATION OF LAW FOR ANY PERSON, UNLESS THEY						(
		F	03/17/2023	FINAL SUBMISSION	BL	JL	
ARE ACTING UNDER THE DIRECTION OF A LICENSED PROFESSIONAL ENGINEER, ARCHITECT, LANDSCAPE ARCHITECT OR LAND SURVEYOR TO ALTER AN ITEM IN ANY WAY. IF AN ITEM BEARING THE STAMP OF A LICENSED PROFESSIONAL IS ALTERED, THE ALTERING ENGINEER, ARCHITECT, LANDSCAPE ARCHITECT OR LAND SURVEYOR SHALL STAMP THE DOCUMENT AND INCLUDE THE NOTATION "ALTERED BY" FOLLOWED BY THEIR SIGNATURE, THE DATE OF SUCH ALTERATION, AND A SPECIFIC DESCRIPTION OF THE ALTERATION.	Е	01/24/2023	DRAFT FINAL SUBMISSION	RB	JL		
	D	11/16/2022	PRELIMINARY DRAFT FINAL SUBMISSION	RB	JL		
	С	04/29/2022	60% DESIGN SUBMISSION	RB	JL		
	В	03/22/2022	PRELIMINARY DESIGN DEVELOPMENT	BV	TK		
	А	02/14/2022	PRELIMINARY PROGRESS	BV	TK		
		No.	DATE	SUBMITTAL / REVISION DESCRIPTION	DB	APP	DRA



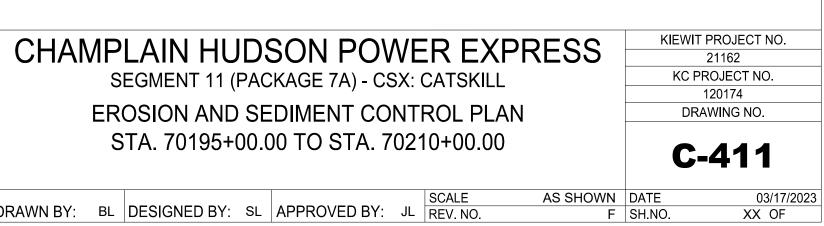


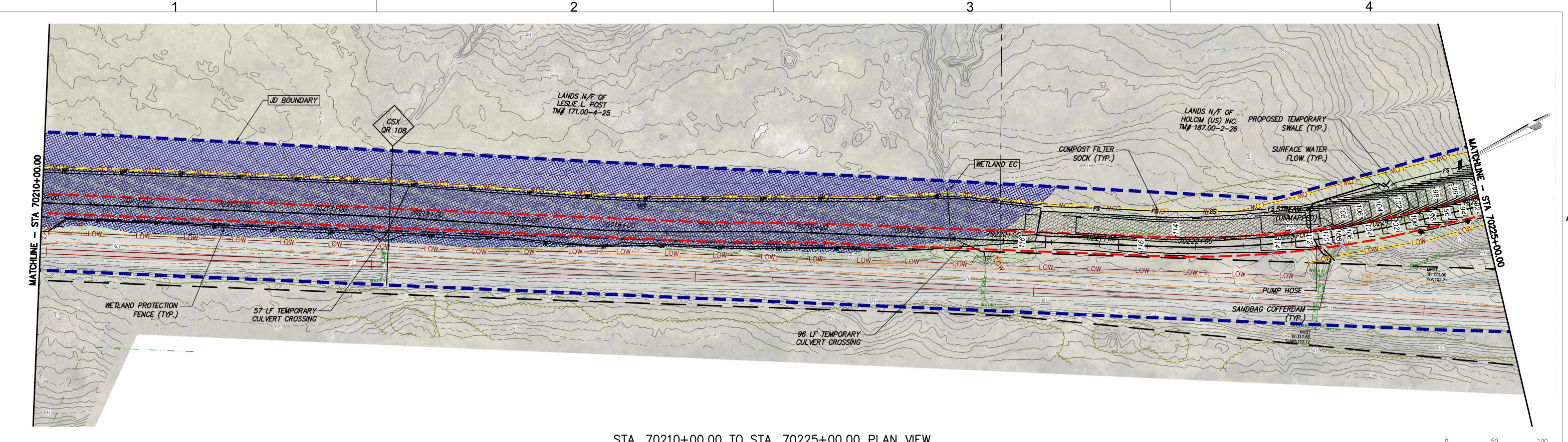






								ſ
	IT IS A VIOLATION OF LAW FOR ANY PERSON, UNLESS THEY ARE ACTING UNDER THE DIRECTION OF A LICENSED		F	03/17/2023	FINAL SUBMISSION	BL	JL	
PROFESSIONAL ENGINEER, ARCHITECT, LANDSCAPE ARCHITECT		Е	01/24/2023	DRAFT FINAL SUBMISSION	RB	JL		
	OR LAND SURVEYOR TO ALTER AN ITEM IN ANY WAY. IF AN ITEM BEARING THE STAMP OF A LICENSED PROFESSIONAL IS ALTERED, THE ALTERING ENGINEER, ARCHITECT, LANDSCAPE ARCHITECT OR LAND SURVEYOR SHALL STAMP THE DOCUMENT	D	11/16/2022	PRELIMINARY DRAFT FINAL SUBMISSION	RB	JL		
			С	04/29/2022	60% DESIGN SUBMISSION	RB	JL	
AND INCLUDE THE NOTATION "ALTERED BY" FOLLOWED BY THEIR SIGNATURE, THE DATE OF SUCH ALTERATION, AND A		В	03/22/2022	PRELIMINARY DESIGN DEVELOPMENT	BV	TK		
	SPECIFIC DESCRIPTION OF THE ALTERATION.		А	02/14/2022	PRELIMINARY PROGRESS	BV	TK	
			No.	DATE	SUBMITTAL / REVISION DESCRIPTION	DB	APP	DRA





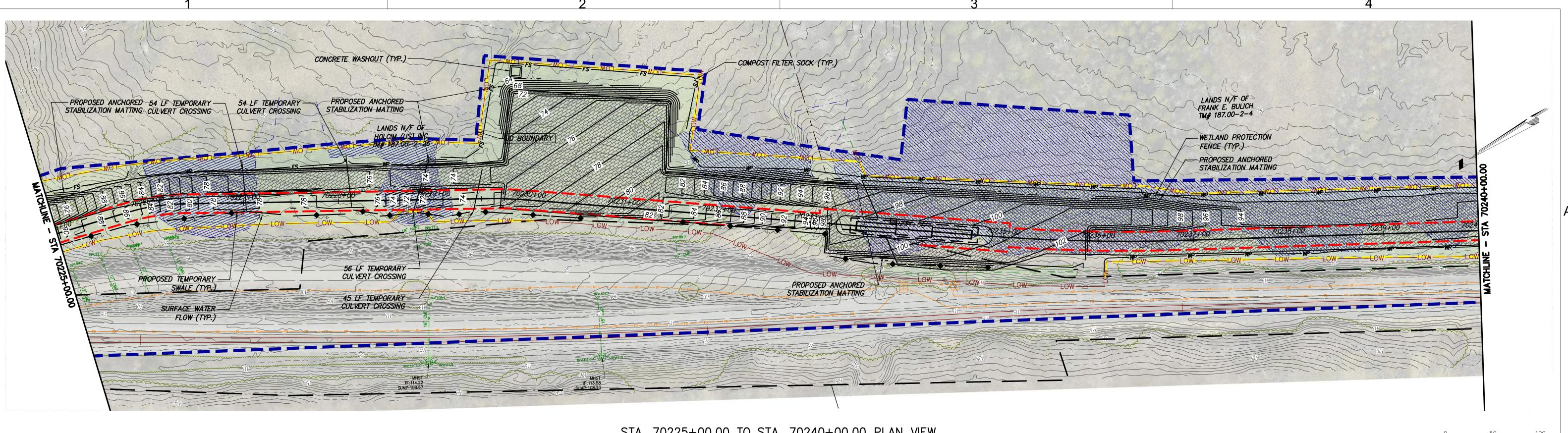




STA. 70210+00.00 TO STA. 70225+00.00 PLAN VIEW SCALE: 1" = 50'

IT IS A VIOLATION OF LAW FOR ANY PERSON, UNLESS THEY ARE ACTING UNDER THE DIRECTION OF A LICENSED PROFESSIONAL ENGINEER, ARCHITECT, LANDSCAPE ARCHITECT OR LAND SURVEYOR TO ALTER AN ITEM IN ANY WAY. IF AN ITEM BEARING THE STAMP OF A LICENSED PROFESSIONAL IS ALTERED, THE ALTERING ENGINEER, ARCHITECT, LANDSCAPE ARCHITECT OR LAND SURVEYOR SHALL STAMP THE DOCUMENT AND INCLUDE THE NOTATION "ALTERED BY" FOLLOWED BY THEIR SIGNATURE, THE DATE OF SUCH ALTERATION, AND A SPECIFIC DESCRIPTION OF THE ALTERATION.						'	
	F	03/17/2023	FINAL SUBMISSION	BL	JL		
	Е	01/24/2023	DRAFT FINAL SUBMISSION	RB	JL		
	D	11/16/2022	PRELIMINARY DRAFT FINAL SUBMISSION	RB	JL		
	С	04/29/2022	60% DESIGN SUBMISSION	RB	JL]	
	В	03/22/2022	PRELIMINARY DESIGN DEVELOPMENT	BV	TK	1	
	А	02/14/2022	PRELIMINARY PROGRESS	BV	TK		
		No.	DATE	SUBMITTAL / REVISION DESCRIPTION	DB	APP	

CHAMPLAIN HUDSON POWER EXPRESS	KIEWIT PROJECT NO.		
UNAMPLAIN NUUSUN PUWER EXPRESS	21162		
SEGMENT 11 (PACKAGE 7A) - CSX: CATSKILL	KC PROJECT NO.		
	120174		
EROSION AND SEDIMENT CONTROL PLAN	DRAWING NO.		
STA. 70210+00.00 TO STA. 70225+00.00	C-412		
SCALE AS SHOWN	DATE 03/17/2	2023	
DRAWN BY: BL DESIGNED BY: SL APPROVED BY: JL REV. NO. F	SH.NO. XX OF		





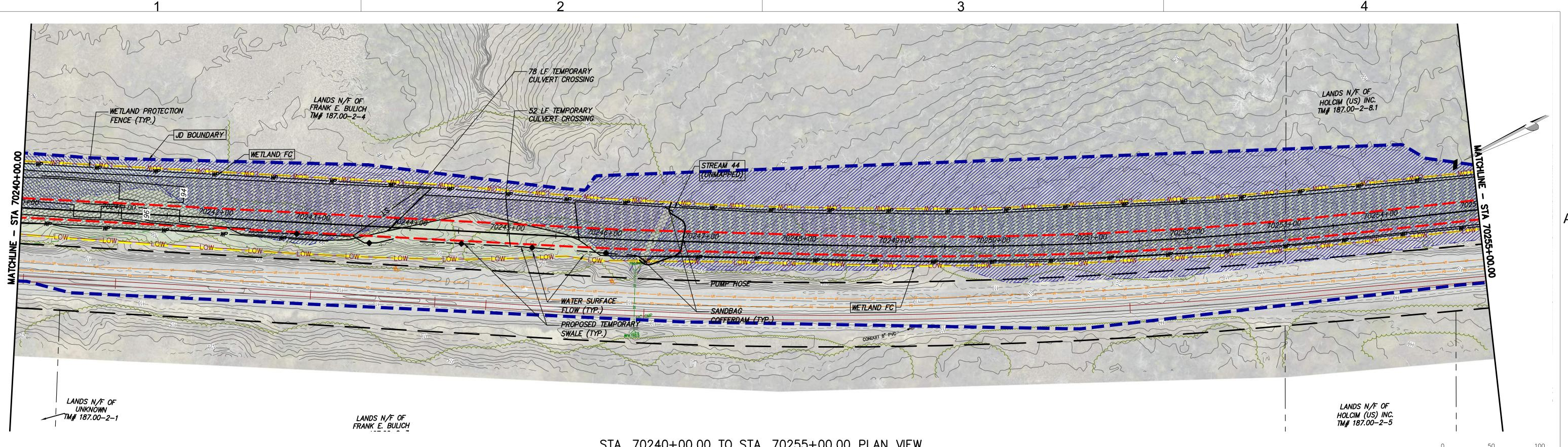




STA. 70225+00.00 TO STA. 70240+00.00 PLAN VIEW SCALE: 1" = 50'

				1		1	
							(
	IT IS A VIOLATION OF LAW FOR ANY PERSON, UNLESS THEY	F	03/17/2023	FINAL SUBMISSION	BL		
ARE ACTING UNDER THE DIRECTION OF A LICENSED PROFESSIONAL ENGINEER, ARCHITECT, LANDSCAPE ARCHITECT	E		DRAFT FINAL SUBMISSION	RB	JL		
	OR LAND SURVEYOR TO ALTER AN ITEM IN ANY WAY. IF AN ITEM BEARING THE STAMP OF A LICENSED PROFESSIONAL IS	D	11/16/2022	PRELIMINARY DRAFT FINAL SUBMISSION	RB	JL	
ALTERED, THE ALTERING ENGINEER, ARCHITECT, LANDSCAPE ARCHITECT OR LAND SURVEYOR SHALL STAMP THE DOCUMENT AND INCLUDE THE NOTATION "ALTERED BY" FOLLOWED BY THEIR SIGNATURE, THE DATE OF SUCH ALTERATION, AND A SPECIFIC DESCRIPTION OF THE ALTERATION.	С	04/29/2022	60% DESIGN SUBMISSION	RB	JL		
	В	03/22/2022	PRELIMINARY DESIGN DEVELOPMENT	BV	TK		
	А	02/14/2022	PRELIMINARY PROGRESS	BV	TK		
		No.	DATE	SUBMITTAL / REVISION DESCRIPTION	DB	APP	DRA

KIEWIT PROJECT NO. CHAMPLAIN HUDSON POWER EXPRESS 21162 SEGMENT 11 (PACKAGE 7A) - CSX: CATSKILL KC PROJECT NO. 120174 EROSION AND SEDIMENT CONTROL PLAN DRAWING NO. STA. 70225+00.00 TO STA. 70240+00.00 **C-413** DRAWN BY: BL DESIGNED BY: SL APPROVED BY: JL SCALE REV. NO. AS SHOWN DATE F SH.NO. 03/17/2023 XX OF









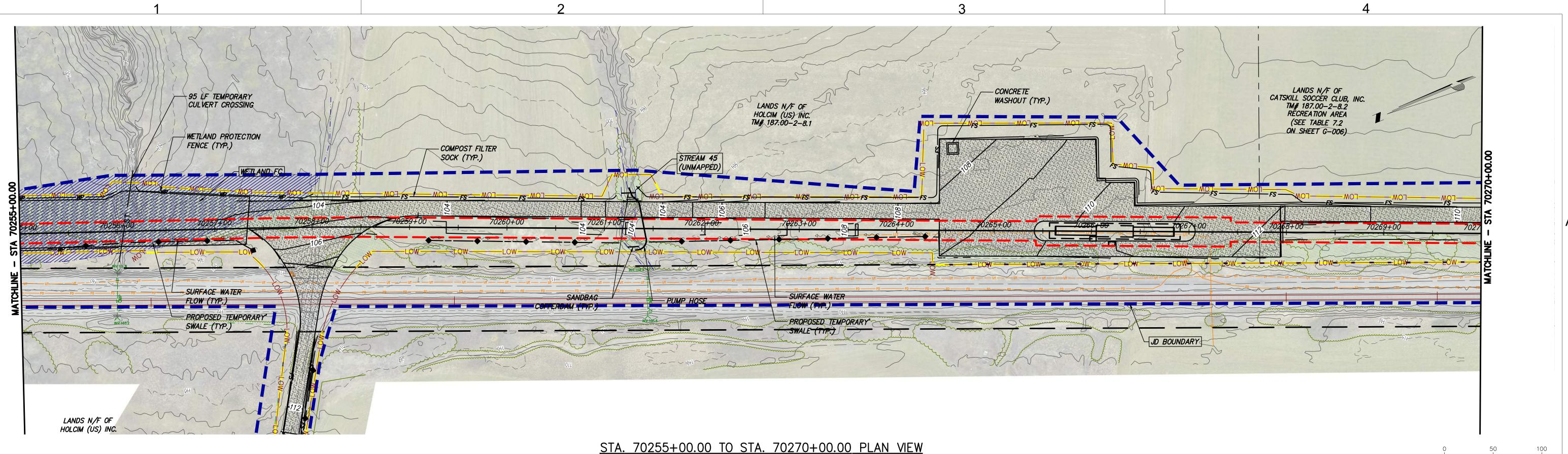
STA. 70240+00.00 TO STA. 70255+00.00 PLAN VIEW SCALE: 1" = 50'

IT IS A VIOLATION OF LAW FOR ANY PERSON, UNLESS THEY ARE ACTING UNDER THE DIRECTION OF A LICENSED PROFESSIONAL ENGINEER, ARCHITECT, LANDSCAPE ARCHITECT OR LAND SURVEYOR TO ALTER AN ITEM IN ANY WAY. IF AN ITEM BEARING THE STAMP OF A LICENSED PROFESSIONAL IS ALTERED, THE ALTERING ENGINEER, ARCHITECT, LANDSCAPE ARCHITECT OR LAND SURVEYOR SHALL STAMP THE DOCUMENT AND INCLUDE THE NOTATION "ALTERED BY" FOLLOWED BY THEIR SIGNATURE, THE DATE OF SUCH ALTERATION, AND A SPECIFIC DESCRIPTION OF THE ALTERATION.						'	
	F	03/17/2023	FINAL SUBMISSION	BL	JL		
	Е	01/24/2023	DRAFT FINAL SUBMISSION	RB	JL	1	
	D	11/16/2022	PRELIMINARY DRAFT FINAL SUBMISSION	RB	JL		
	С	04/29/2022	60% DESIGN SUBMISSION	RB	JL		
	В	03/22/2022	PRELIMINARY DESIGN DEVELOPMENT	BV	TK	1	
	А	02/14/2022	PRELIMINARY PROGRESS	BV	TK		
		No.	DATE	SUBMITTAL / REVISION DESCRIPTION	DB	APP	DR

KIEWIT PROJECT NO. CHAMPLAIN HUDSON POWER EXPRESS 21162 SEGMENT 11 (PACKAGE 7A) - CSX: CATSKILL KC PROJECT NO. 120174 EROSION AND SEDIMENT CONTROL PLAN DRAWING NO. STA. 70240+00.00 TO STA. 70255+00.00 **C-414** DRAWN BY: BL DESIGNED BY: SL APPROVED BY: JL SCALE REV. NO. AS SHOWN DATE F SH.NO. 03/17/2023 XX OF

B

Scale in feet



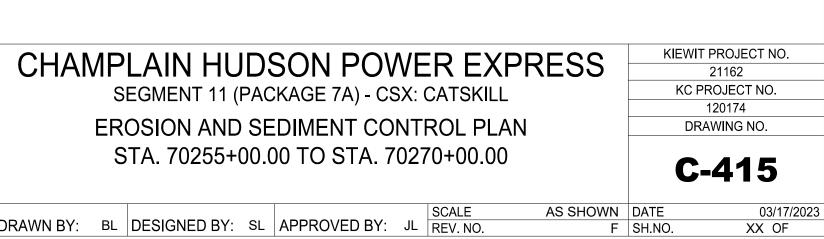






STA. 70255+00.00 TO STA. 70270+00.00 PLAN VIEW SCALE: 1" = 50'

							- (
IT IS A VIOLATION OF LAW FOR ANY PERSON, UNLESS THEY ARE ACTING UNDER THE DIRECTION OF A LICENSED PROFESSIONAL ENGINEER, ARCHITECT, LANDSCAPE ARCHITECT OR LAND SURVEYOR TO ALTER AN ITEM IN ANY WAY. IF AN ITEM BEARING THE STAMP OF A LICENSED PROFESSIONAL IS ALTERED, THE ALTERING ENGINEER, ARCHITECT, LANDSCAPE ARCHITECT OR LAND SURVEYOR SHALL STAMP THE DOCUMENT AND INCLUDE THE NOTATION "ALTERED BY" FOLLOWED BY THEIR SIGNATURE, THE DATE OF SUCH ALTERATION, AND A SPECIFIC DESCRIPTION OF THE ALTERATION.	F	03/17/2023	FINAL SUBMISSION	BL	JL	-	
	Е	01/24/2023	DRAFT FINAL SUBMISSION	RB	JL	1	
	D	11/16/2022	PRELIMINARY DRAFT FINAL SUBMISSION	RB	JL		
	С	04/29/2022	60% DESIGN SUBMISSION	RB	JL		
	В	03/22/2022	PRELIMINARY DESIGN DEVELOPMENT	BV	TK		
	А	02/14/2022	PRELIMINARY PROGRESS	BV	TK		
		No.	DATE	SUBMITTAL / REVISION DESCRIPTION	DB	APP	



B

Scale in feet