

STA. 20240+00 TO STA. 20255+00 PROFILE VIEW

SCALE: H: 1" = 50' V: 1" = 10'







IT IS A VIOLATION OF LAW FOR ANY PERSON, UNLESS THEY ARE
ACTING UNDER THE DIRECTION OF A LICENSED PROFESSIONAL
ENGINEER, ARCHITECT, LANDSCAPE ARCHITECT OR LAND
SURVEYOR TO ALTER AN ITEM IN ANY WAY. IF AN ITEM BEARING THE
STAMP OF A LICENSED PROFESSIONAL IS ALTERED, THE ALTERING
ENGINEER, ARCHITECT, LANDSCAPE ARCHITECT OR LAND
SURVEYOR SHALL STAMP THE DOCUMENT AND INCLUDE THE
NOTATION "ALTERED BY" FOLLOWED BY THEIR SIGNATURE, THE
DATE OF SUCH ALTERATION, AND A SPECIFIC DESCRIPTION
OF THE ALTERATION.

					(
					٥
D	04/28/2022	60% SUBMISSION	JM	JR	J
С	03/04/2022	PROGRESS SUBMISSION	JM	JR	
В	02/23/2022	PROGRESS SUBMISSION	JM	JR	
Α	01/26/2022	30% SUBMISSION	JM	JR	
No.	DATE	SUBMITTAL / REVISION DESCRIPTION	DB	APP	DRA

CHAMPLAIN HUDSON POWER EXPRESS	
SEGMENT 3 - PACKAGE 2 - FORT ANN TO KINGSBURY	
STA. 20240+00 TO STA. 20255+00 PLAN AND PROFILE	

KIEWIT PROJECT NO.
21162
CHA PROJECT NO.
066076
DRAWING NO.

C-117

ED **DATE** 03/04/2022

X SH.NO. XXX OF XXX

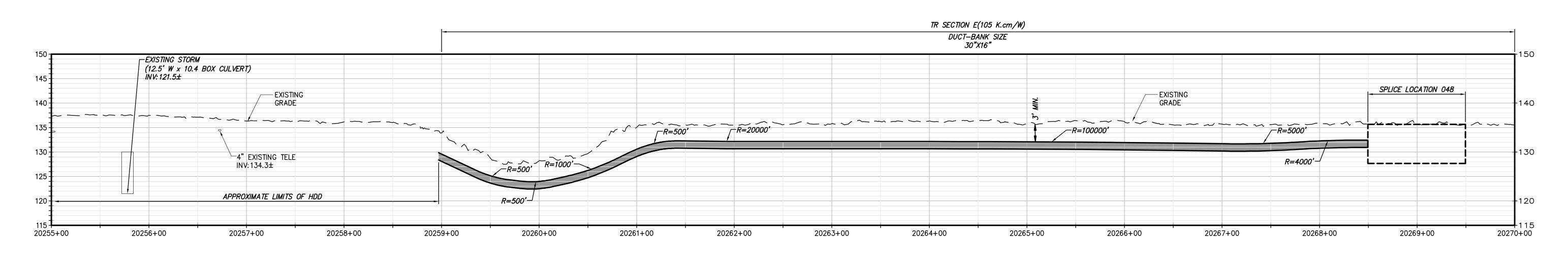
DATE OF SUCH ALTERATION, AND A SPECIFIC DESCRIPTION
OF THE ALTERATION.

B 02/23/2022 PROGRESS SUBMISSION
A 01/26/2022 30% SUBMISSION

NO DATE SUBMITTAL / PEVISION DESCRIP

RAWN BY: XXX DESIGNED BY: XXX APPROVED BY: XXX REV. NO.

AS NOTED DATE
X SH.NO.



STA. 20255+00 TO STA. 20270+00 PROFILE VIEW SCALE: H: 1" = 50' V: 1" = 10'







IT IS A VIOLATION OF LAW FOR ANY PERSON, UNLESS THEY ARE ACTING UNDER THE DIRECTION OF A LICENSED PROFESSIONAL ENGINEER, ARCHITECT, LANDSCAPE ARCHITECT OR LAND SURVEYOR TO ALTER AN ITEM IN ANY WAY. IF AN ITEM BEARING THE STAMP OF A LICENSED PROFESSIONAL IS ALTERED, THE ALTERING ENGINEER, ARCHITECT, LANDSCAPE ARCHITECT OR LAND SURVEYOR SHALL STAMP THE DOCUMENT AND INCLUDE THE NOTATION "ALTERED BY" FOLLOWED BY THEIR SIGNATURE, THE DATE OF SUCH ALTERATION, AND A SPECIFIC DESCRIPTION
OF THE ALTERATION.

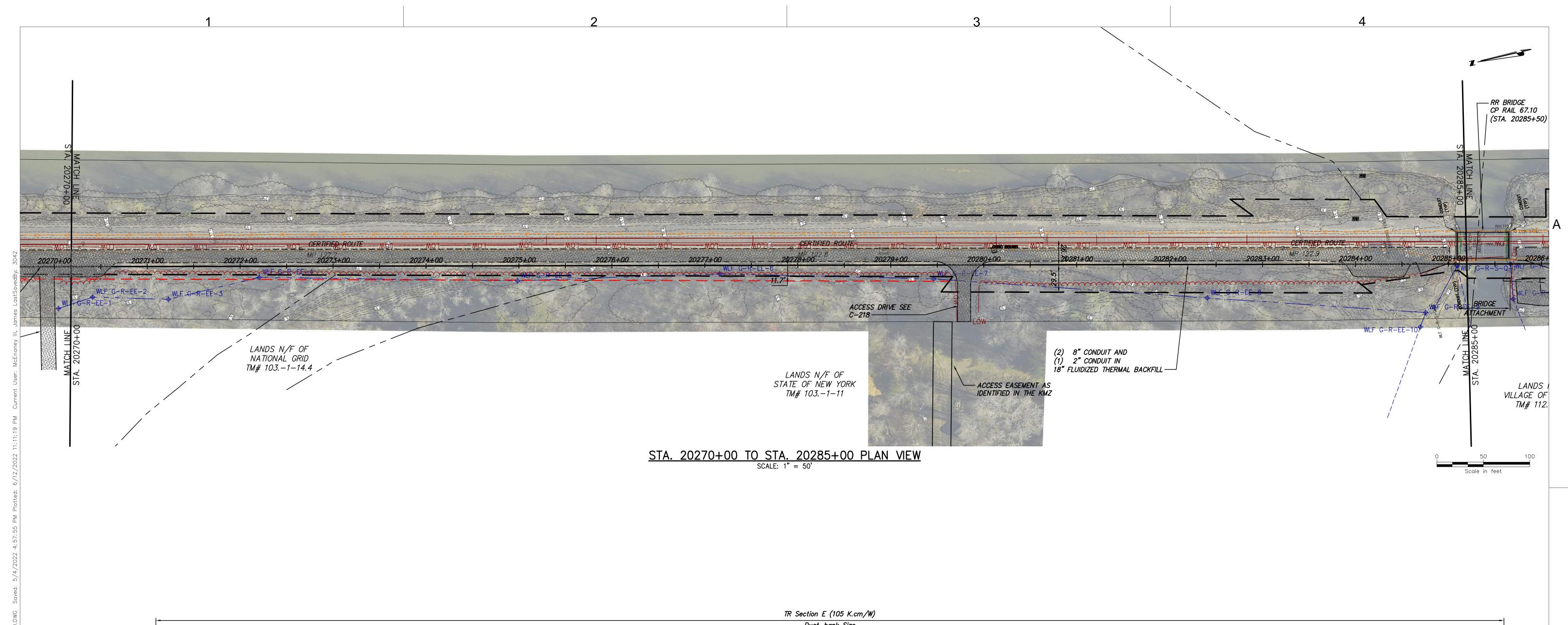
-						→ CHAMPLAIN HUDSON POWER EX
						SEGMENT 3 - PACKAGE 2 - FORT ANN TO KIN
	D	04/28/2022	60% SUBMISSION	JM	JR	│ STA. 20255+00 TO STA. 20270+00 PLAN AND
	С	03/04/2022	PROGRESS SUBMISSION	JM	JR	
	В	02/23/2022	PROGRESS SUBMISSION	JM	JR	
	Α	01/26/2022	30% SUBMISSION	JM	JR	
	No.	DATE	SUBMITTAL / REVISION DESCRIPTION	DB	APP	DRAWN BY: XXX DESIGNED BY: XXX APPROVED BY: XXX REV. NO.

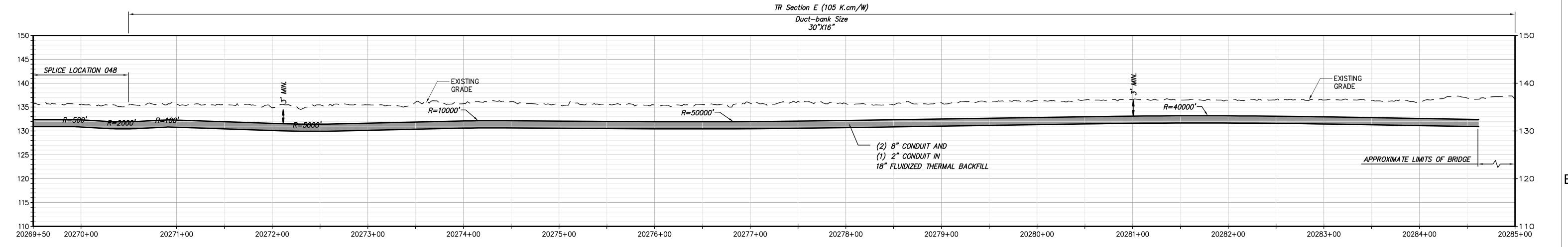
CHAMPLAIN HUDSON POWER EXPRESS	
SEGMENT 3 - PACKAGE 2 - FORT ANN TO KINGSBURY	
STA. 20255+00 TO STA. 20270+00 PLAN AND PROFILE	

KIEWIT PROJECT NO.	
21162	
CHA PROJECT NO.	
066076	
DRAWING NO.	

C-118

AS NOTED DATE X SH.NO. XXX OF XXX





STA. 20270+00 TO STA. 20285+00 PROFILE VIEW SCALE: H: 1" = 50' V: 1" = 10'







IT IS A VIOLATION OF LAW FOR ANY PERSON, UNLESS THEY ARE ACTING UNDER THE DIRECTION OF A LICENSED PROFESSIONAL ENGINEER, ARCHITECT, LANDSCAPE ARCHITECT OR LAND SURVEYOR TO ALTER AN ITEM IN ANY WAY. IF AN ITEM BEARING THE STAMP OF A LICENSED PROFESSIONAL IS ALTERED, THE ALTERING ENGINEER, ARCHITECT, LANDSCAPE ARCHITECT OR LAND SURVEYOR SHALL STAMP THE DOCUMENT AND INCLUDE THE NOTATION "ALTERED BY" FOLLOWED BY THEIR SIGNATURE, THE DATE OF SUCH ALTERATION, AND A SPECIFIC DESCRIPTION
OF THE ALTERATION.

						CHAMPLAIN HUDSON POWER EX SEGMENT 3 - PACKAGE 2 - FORT ANN TO KIN
	D	04/28/2022	60% SUBMISSION	JM	JR	STA. 20270+00 TO STA. 20285+00 PLAN AND
	С	03/04/2022	PROGRESS SUBMISSION	JM	JR	
	В	02/23/2022	PROGRESS SUBMISSION	JM	JR	
Ī	Α	01/26/2022	30% SUBMISSION	JM	JR	
	No.	DATE	SUBMITTAL / REVISION DESCRIPTION	DB	APP	DRAWN BY: XXX DESIGNED BY: XXX APPROVED BY: XXX REV. NO.

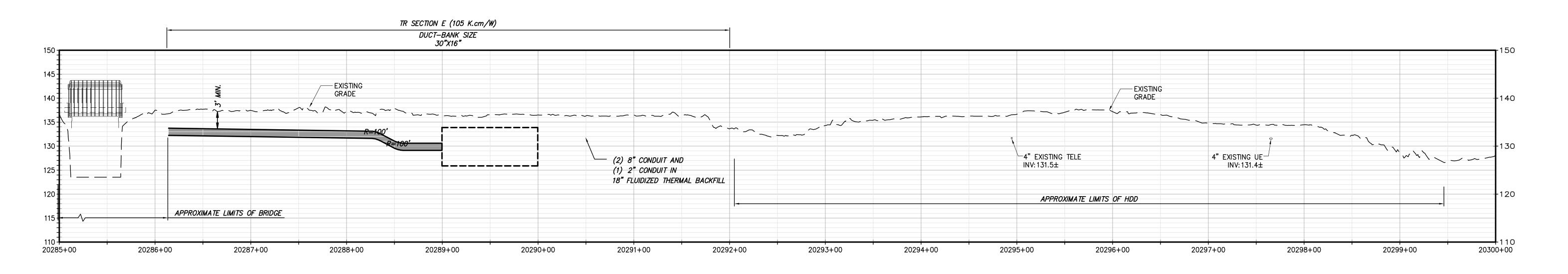
CHAMPLAIN HUDSON POWER EXPRESS **SEGMENT 3 - PACKAGE 2 - FORT ANN TO KINGSBURY** STA. 20270+00 TO STA. 20285+00 PLAN AND PROFILE

KIEWIT PROJECT NO. 21162 CHA PROJECT NO. 066076 DRAWING NO.

C-119

XXX OF XXX

AS NOTED DATE



STA. 20285+00 TO STA. 20300+00 PROFILE VIEW SCALE: H: 1" = 50' V: 1" = 10'







IT IS A VIOLATION OF LAW FOR ANY PERSON, UNLESS THEY ARE ACTING UNDER THE DIRECTION OF A LICENSED PROFESSIONAL ENGINEER, ARCHITECT, LANDSCAPE ARCHITECT OR LAND SURVEYOR TO ALTER AN ITEM IN ANY WAY. IF AN ITEM BEARING THE STAMP OF A LICENSED PROFESSIONAL IS ALTERED, THE ALTERING ENGINEER, ARCHITECT, LANDSCAPE ARCHITECT OR LAND SURVEYOR SHALL STAMP THE DOCUMENT AND INCLUDE THE NOTATION "ALTERED BY" FOLLOWED BY THEIR SIGNATURE, THE DATE OF SUCH ALTERATION, AND A SPECIFIC DESCRIPTION OF THE ALTERATION.	
of the Acteration.	

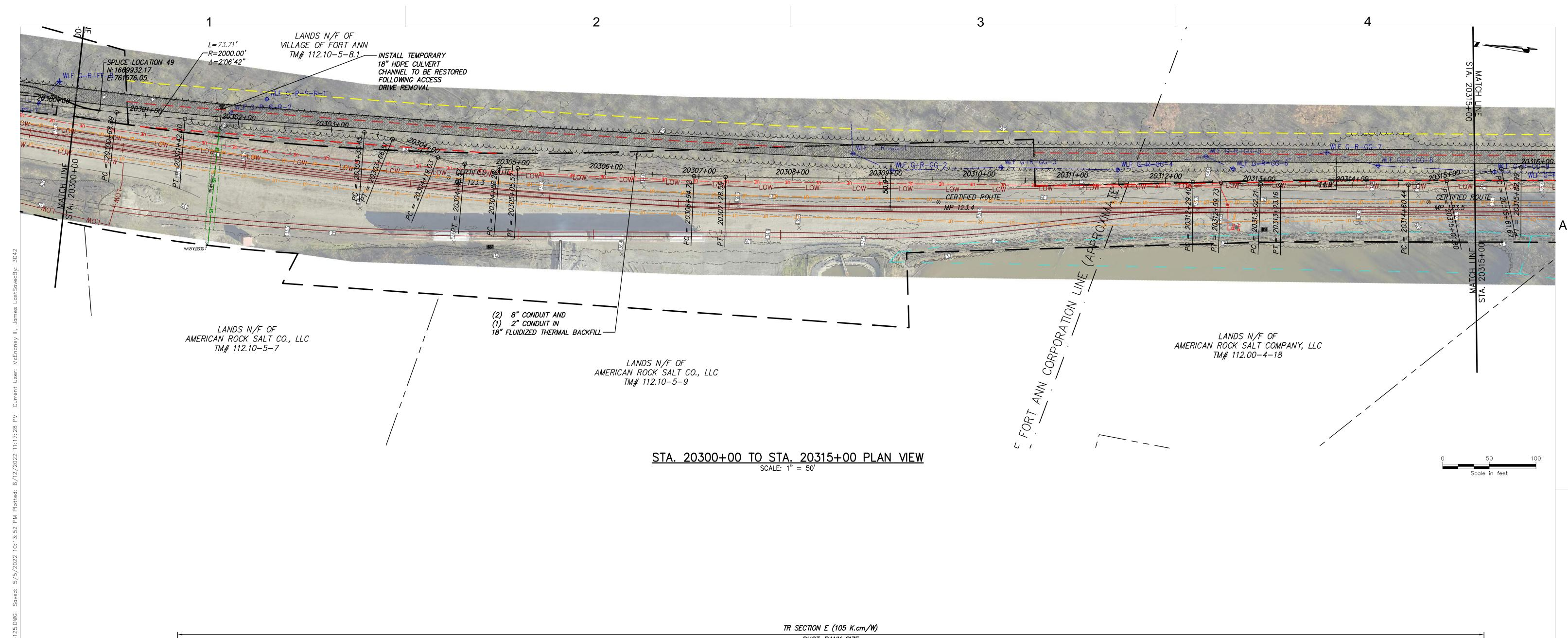
					CHAMPLAIN HUDSON POWER EX
					SEGMENT 3 - PACKAGE 2 - FORT ANN TO KIN
					CTA 20205 LOO TO CTA 20200 LOO DI ANI ANI
D	04/28/2022	60% SUBMISSION	JM	JR	STA. 20285+00 TO STA. 20300+00 PLAN ANI
С	03/04/2022	PROGRESS SUBMISSION	JM	JR	
В	02/23/2022	PROGRESS SUBMISSION	JM	JR	
Α	01/26/2022	30% SUBMISSION	JM	JR	
No.	DATE	SUBMITTAL / REVISION DESCRIPTION	DB	APP	DRAWN BY: XXX DESIGNED BY: XXX APPROVED BY: XXX REV. NO.

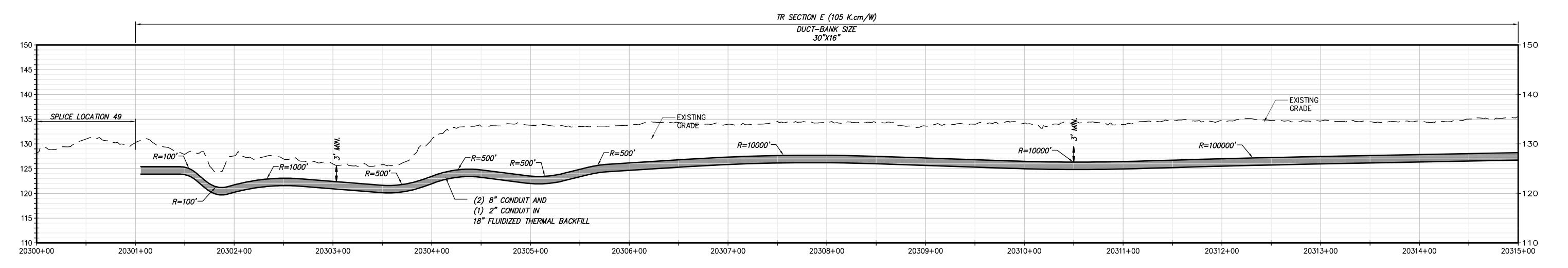
CHAMPLAIN HUDSON POWER EXPRESS	
SEGMENT 3 - PACKAGE 2 - FORT ANN TO KINGSBURY	
STA. 20285+00 TO STA. 20300+00 PLAN AND PROFILE	

KIEWIT PROJECT NO. 21162 CHA PROJECT NO. DRAWING NO.

C-120

AS NOTED DATE X SH.NO. XXX OF XXX





STA. 20300+00 TO STA. 20315+00 PROFILE VIEW SCALE: H:1" = 50' V:1" = 10'







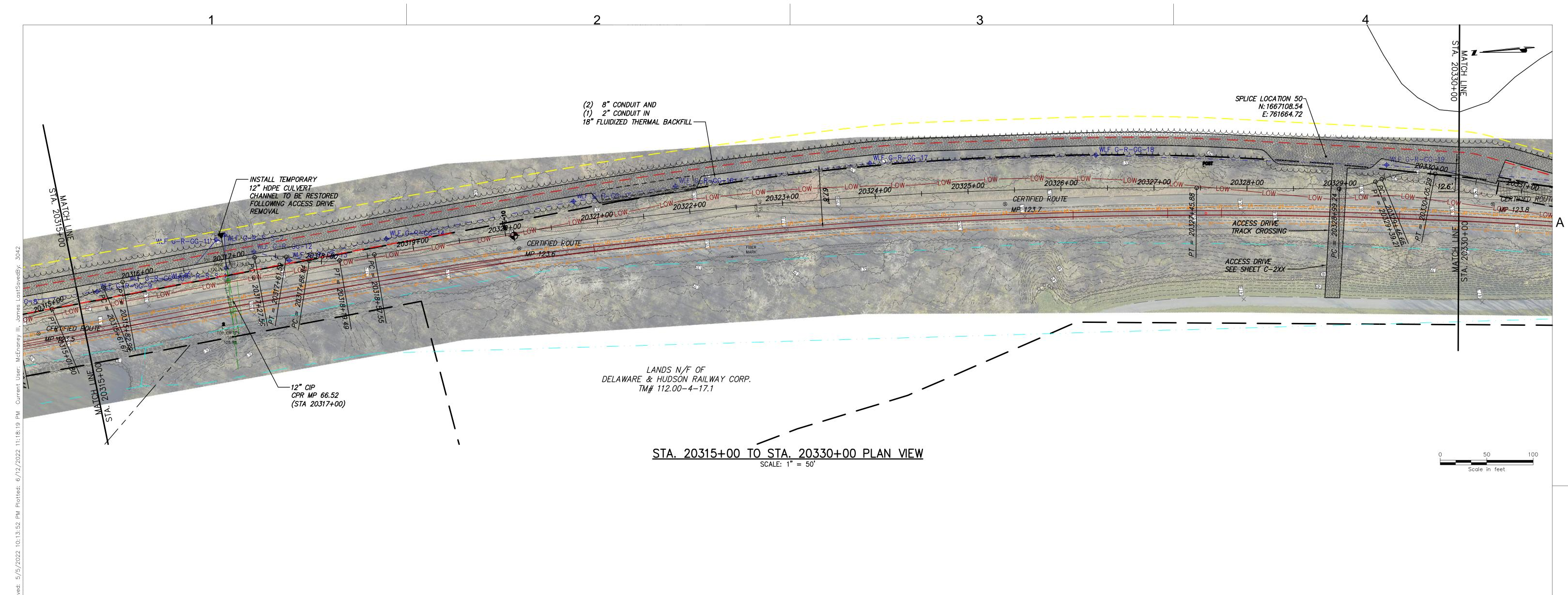
IT IS A VIOLATION OF LAW FOR ANY PERSON, UNLESS THEY ARE ACTING UNDER THE DIRECTION OF A LICENSED PROFESSIONAL ENGINEER, ARCHITECT, LANDSCAPE ARCHITECT OR LAND SURVEYOR TO ALTER AN ITEM IN ANY WAY. IF AN ITEM BEARING THE STAMP OF A LICENSED PROFESSIONAL IS ALTERED, THE ALTERING ENGINEER, ARCHITECT, LANDSCAPE ARCHITECT OR LAND SURVEYOR SHALL STAMP THE DOCUMENT AND INCLUDE THE NOTATION "ALTERED BY" FOLLOWED BY THEIR SIGNATURE, THE DATE OF SUCH ALTERATION, AND A SPECIFIC DESCRIPTION
OF THE ALTERATION.

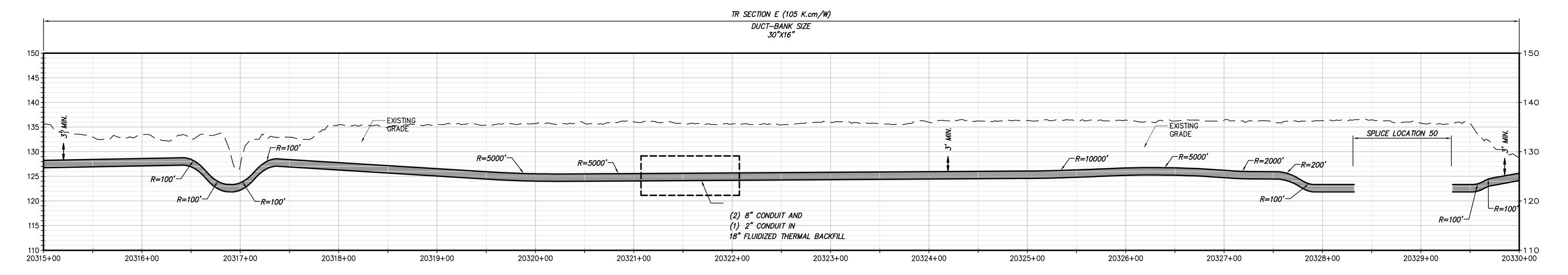
					CHAMPLAIN HUDSON POWER EX SEGMENT 3 - PACKAGE 2 - FORT ANN TO KIN
D	04/28/2022	60% SUBMISSION	JM	JR	STA. 20300+00 TO STA. 20315+00 PLAN AND
С	03/04/2022	PROGRESS SUBMISSION	JM	JR	
В	02/23/2022	PROGRESS SUBMISSION	JM	JR	
Α	01/26/2022	30% SUBMISSION	JM	JR	
No.	DATE	SUBMITTAL / REVISION DESCRIPTION	DB	APP	DRAWN BY: XXX DESIGNED BY: XXX APPROVED BY: XXX REV. NO.

CHAMPLAIN HUDSON POWER EXPRESS **SEGMENT 3 - PACKAGE 2 - FORT ANN TO KINGSBURY** STA. 20300+00 TO STA. 20315+00 PLAN AND PROFILE KIEWIT PROJECT NO. 21162 CHA PROJECT NO. 066076 DRAWING NO.

C-121

AS NOTED DATE XXX OF XXX





STA. 20315+00 TO STA. 20330+00 PROFILE VIEW SCALE: H: 1" = 50' V: 1" = 10'







IT IS A VIOLATION OF LAW FOR ANY PERSON, UNLESS THEY ARE ACTING UNDER THE DIRECTION OF A LICENSED PROFESSIONAL ENGINEER, ARCHITECT, LANDSCAPE ARCHITECT OR LAND SURVEYOR TO ALTER AN ITEM IN ANY WAY. IF AN ITEM BEARING THE STAMP OF A LICENSED PROFESSIONAL IS ALTERED, THE ALTERING ENGINEER, ARCHITECT, LANDSCAPE ARCHITECT OR LAND SURVEYOR SHALL STAMP THE DOCUMENT AND INCLUDE THE NOTATION "ALTERED BY" FOLLOWED BY THEIR SIGNATURE, THE DATE OF SUCH ALTERATION, AND A SPECIFIC DESCRIPTION OF THE ALTERATION.

D	04/28/2022	60% SUBMISSION	JM	JR
С	03/04/2022	PROGRESS SUBMISSION	JM	JR
В	02/23/2022	PROGRESS SUBMISSION	JM	JR
Α	01/26/2022	30% SUBMISSION	JM	JR
No.	DATE	SUBMITTAL / REVISION DESCRIPTION	DB	APF

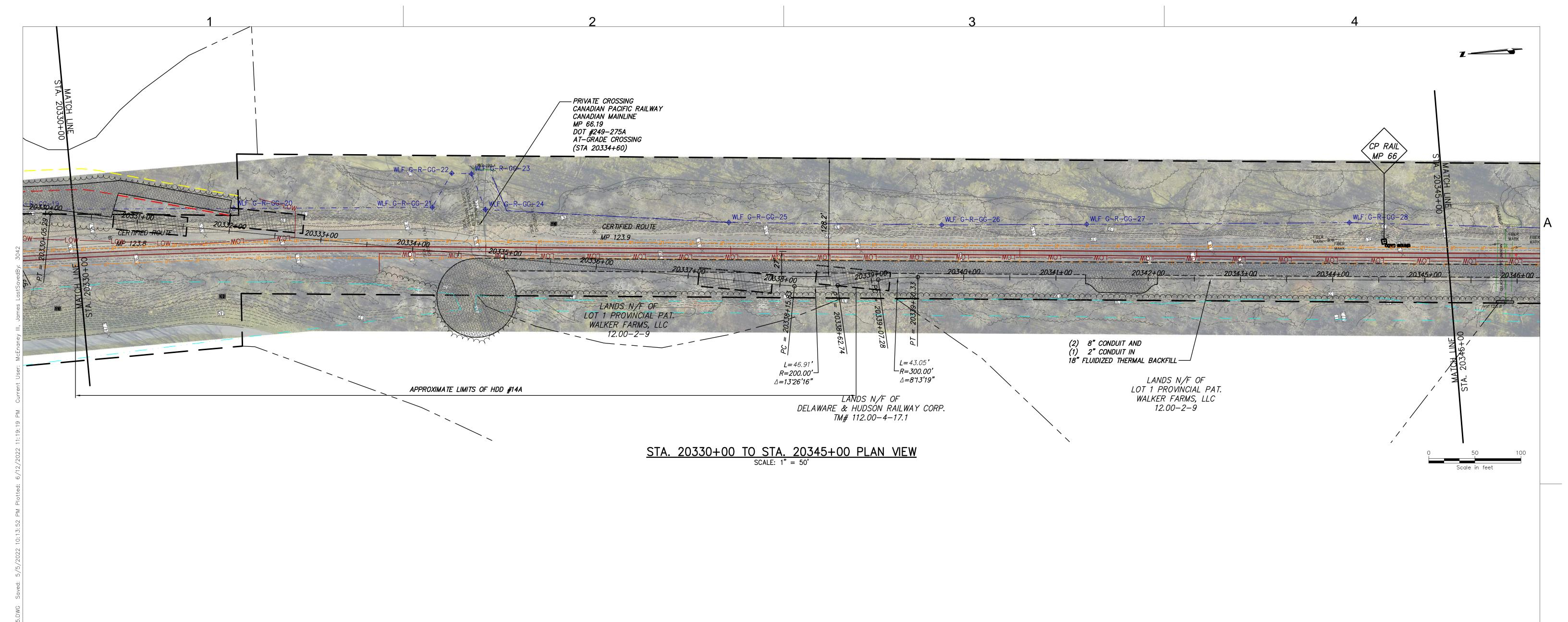
CHAMPLAIN HUDSON POWER EXPRESS SEGMENT 3 - PACKAGE 2 - FORT ANN TO KINGSBURY STA. 20315+00 TO STA. 20330+00 PLAN AND PROFILE

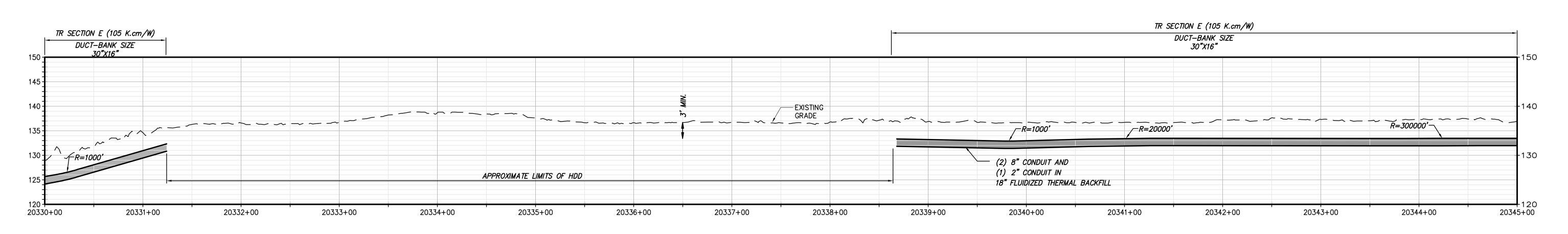
KIEWIT PROJECT NO. 21162 CHA PROJECT NO. 066076 DRAWING NO.

C-122

F 03/04/2

DRAWN BY: XXX DESIGNED BY: XXX APPROVED BY: XXX FEV. NO. X SH.NO. XXX OF XXX





STA. 20330+00 TO STA. 20345+00 PROFILE VIEW SCALE: H: 1" = 50' V: 1" = 10'







IT IS A VIOLATION OF LAW FOR ANY PERSON, UNLESS THEY ARE ACTING UNDER THE DIRECTION OF A LICENSED PROFESSIONAL ENGINEER, ARCHITECT, LANDSCAPE ARCHITECT OR LAND SURVEYOR TO ALTER AN ITEM IN ANY WAY. IF AN ITEM BEARING THE STAMP OF A LICENSED PROFESSIONAL IS ALTERED, THE ALTERING ENGINEER, ARCHITECT, LANDSCAPE ARCHITECT OR LAND SURVEYOR SHALL STAMP THE DOCUMENT AND INCLUDE THE NOTATION "ALTERED BY" FOLLOWED BY THEIR SIGNATURE, THE DATE OF SUCH ALTERATION, AND A SPECIFIC DESCRIPTION
OF THE ALTERATION.

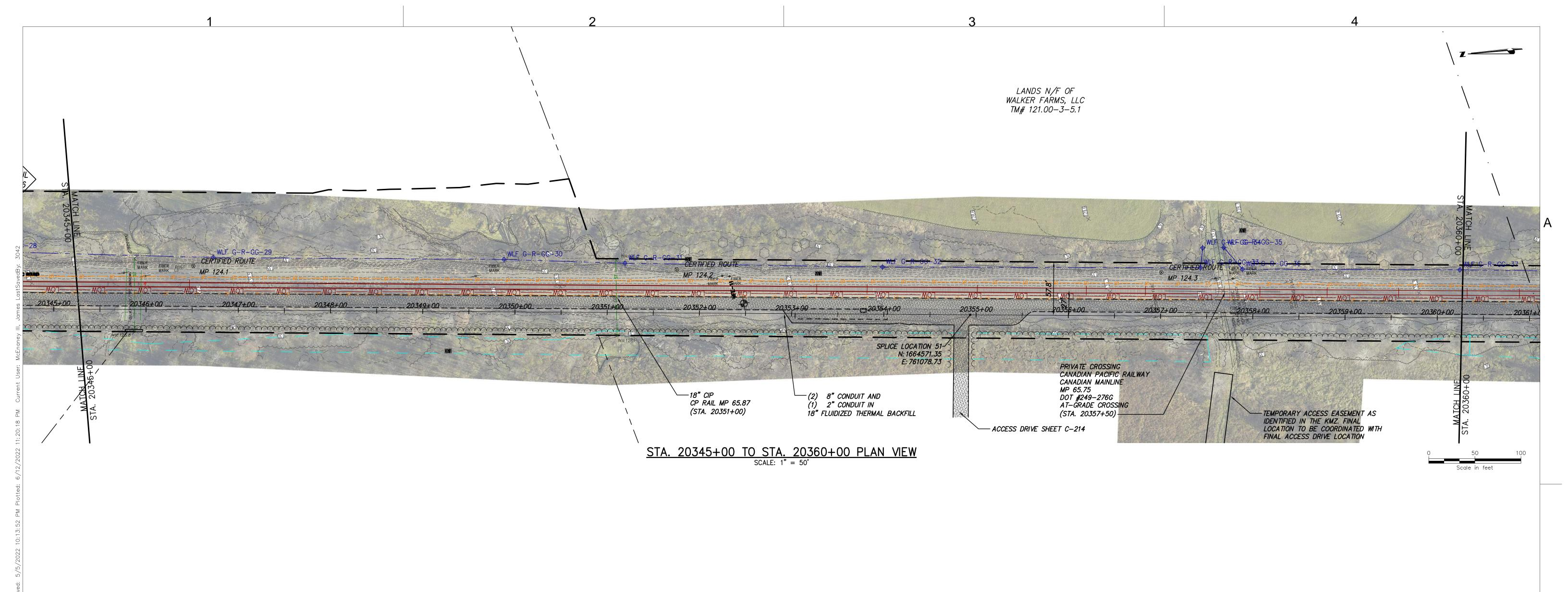
					CHAMPLAIN HUDSON POWER EX SEGMENT 3 - PACKAGE 2 - FORT ANN TO KIN
D	04/28/2022	60% SUBMISSION	JM	JR	STA. 20330+00 TO STA. 20345+00 PLAN ANI
С	03/04/2022	PROGRESS SUBMISSION	JM	JR	
В	02/23/2022	PROGRESS SUBMISSION	JM	JR	
Α	01/26/2022	30% SUBMISSION	JM	JR	
No.	DATE	SUBMITTAL / REVISION DESCRIPTION	DB	APP	DRAWN BY: XXX DESIGNED BY: XXX APPROVED BY: XXX REV. NO.

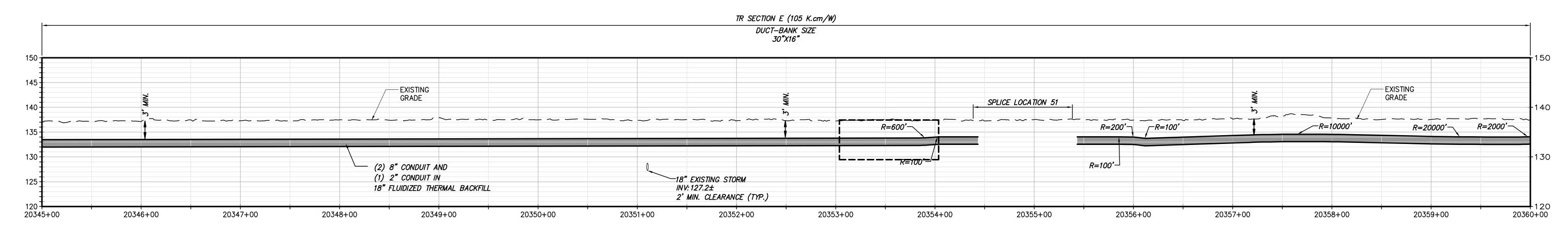
CHAMPLAIN HUDSON POWER EXPRESS **SEGMENT 3 - PACKAGE 2 - FORT ANN TO KINGSBURY** STA. 20330+00 TO STA. 20345+00 PLAN AND PROFILE KIEWIT PROJECT NO. 21162 CHA PROJECT NO. 066076 DRAWING NO.

C-123

AS NOTED DATE

XXX OF XXX





STA. 20345+00 TO STA. 20360+00 PROFILE VIEW SCALE: H: 1" = 50' V: 1" = 10'







IT IS A VIOLATION OF LAW FOR ANY PERSON, UNLESS THEY ARE
ACTING UNDER THE DIRECTION OF A LICENSED PROFESSIONAL
ENGINEER, ARCHITECT, LANDSCAPE ARCHITECT OR LAND
SURVEYOR TO ALTER AN ITEM IN ANY WAY. IF AN ITEM BEARING THE
STAMP OF A LICENSED PROFESSIONAL IS ALTERED, THE ALTERING
ENGINEER, ARCHITECT, LANDSCAPE ARCHITECT OR LAND
SURVEYOR SHALL STAMP THE DOCUMENT AND INCLUDE THE
NOTATION "ALTERED BY" FOLLOWED BY THEIR SIGNATURE, THE
DATE OF SUCH ALTERATION, AND A SPECIFIC DESCRIPTION
OF THE ALTERATION.

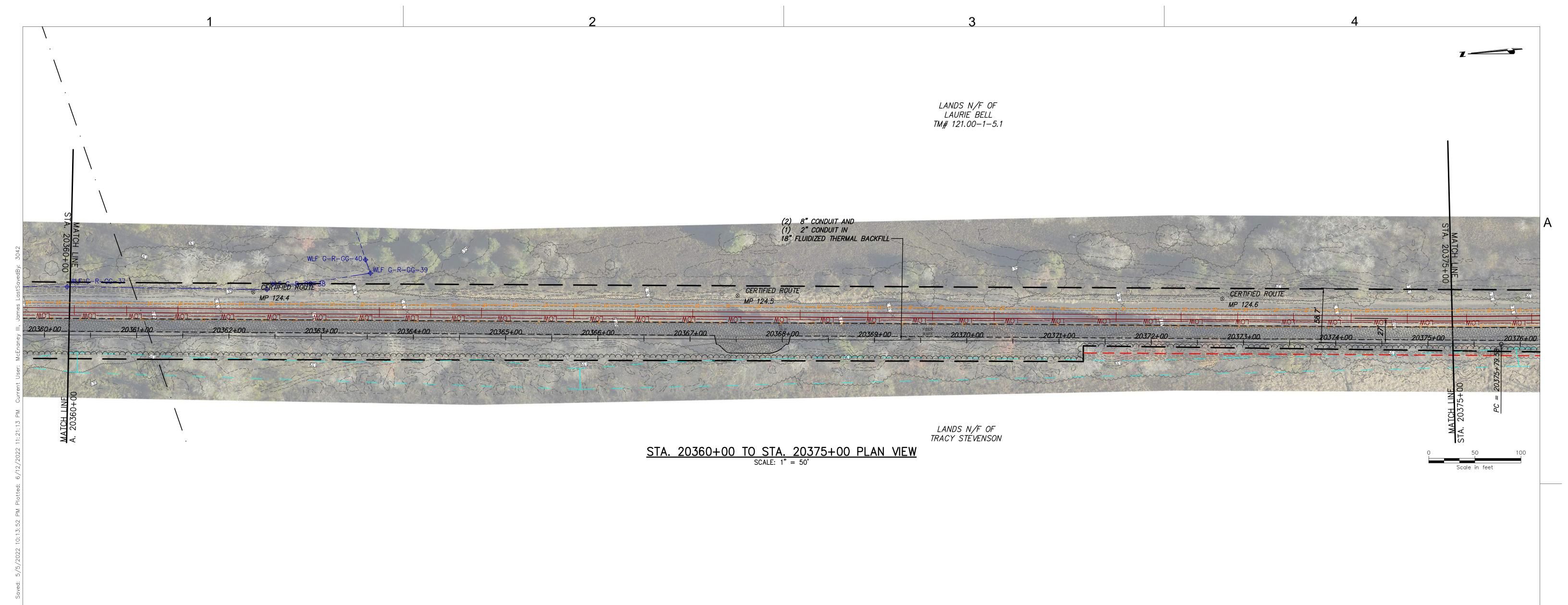
E						CHAMPLAIN HUDSON POWER EX SEGMENT 3 - PACKAGE 2 - FORT ANN TO KIN
	D	04/28/2022	60% SUBMISSION	JM	JR	STA. 20345+00 TO STA. 20360+00 PLAN AND
	С	03/04/2022	PROGRESS SUBMISSION	JM	JR	
	В	02/23/2022	PROGRESS SUBMISSION	JM	JR	
	Α	01/26/2022	30% SUBMISSION	JM	JR	
	No.	DATE	SUBMITTAL / REVISION DESCRIPTION	DB	APP	DRAWN BY: XXX DESIGNED BY: XXX APPROVED BY: XXX REV. NO.

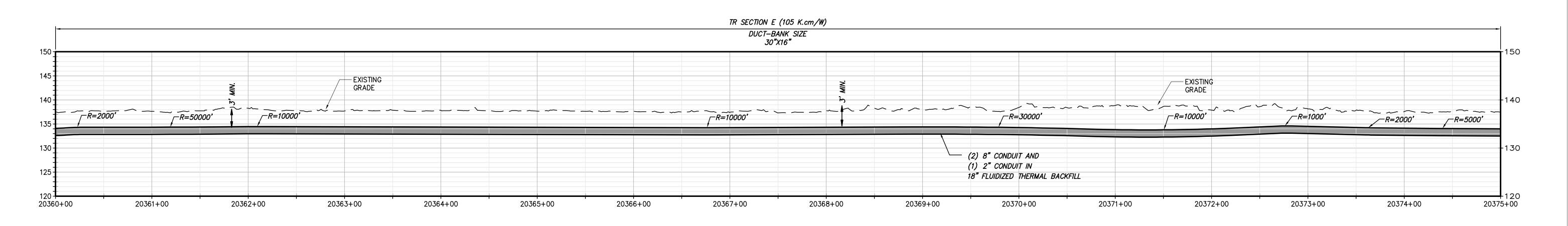
CHAMPLAIN HUDSON POWER EXPRESS	_
SEGMENT 3 - PACKAGE 2 - FORT ANN TO KINGSBURY	_
STA. 20345+00 TO STA. 20360+00 PLAN AND PROFILE	_

KIEWIT PROJECT NO. 21162 CHA PROJECT NO. 066076 DRAWING NO.

C-124

AS NOTED DATE 03/04/2022 X SH.NO. XXX OF XXX





STA. 20360+00 TO STA. 20375+00 PROFILE VIEW SCALE: H: 1" = 50' V: 1" = 10'







ACTING UNDER THE DIRECTION OF A LICENSED PROFESSIONAL ENGINEER, ARCHITECT, LANDSCAPE ARCHITECT OR LAND SURVEYOR TO ALTER AN ITEM IN ANY WAY. IF AN ITEM BEARING THE STAMP OF A LICENSED PROFESSIONAL IS ALTERED, THE ALTERING ENGINEER, ARCHITECT, LANDSCAPE ARCHITECT OR LAND SURVEYOR SHALL STAMP THE DOCUMENT AND INCLUDE THE NOTATION "ALTERED BY" FOLLOWED BY THEIR SIGNATURE, THE DATE OF SUCH ALTERATION, AND A SPECIFIC DESCRIPTION OF THE ALTERATION.
--

-						CHAMPLAIN HUDSON POWER EX SEGMENT 3 - PACKAGE 2 - FORT ANN TO KIN
-	D	04/28/2022	60% SUBMISSION	JM	JR	STA. 20360+00 TO STA. 20375+00 PLAN AND
	С	03/04/2022	PROGRESS SUBMISSION	JM	JR	
	В	02/23/2022	PROGRESS SUBMISSION	JM	JR	
	Α	01/26/2022	30% SUBMISSION	JM	JR	
	No.	DATE	SUBMITTAL / REVISION DESCRIPTION	DB	APP	DRAWN BY: XXX DESIGNED BY: XXX APPROVED BY: XXX REV. NO.
		\ \ \ -	ODDANIA NE / NE VIGION DE OOM HON		,	DRAVVIN DT. XXX DESIGNED DT. XXX APPROVED DT. XXX REV. NO.

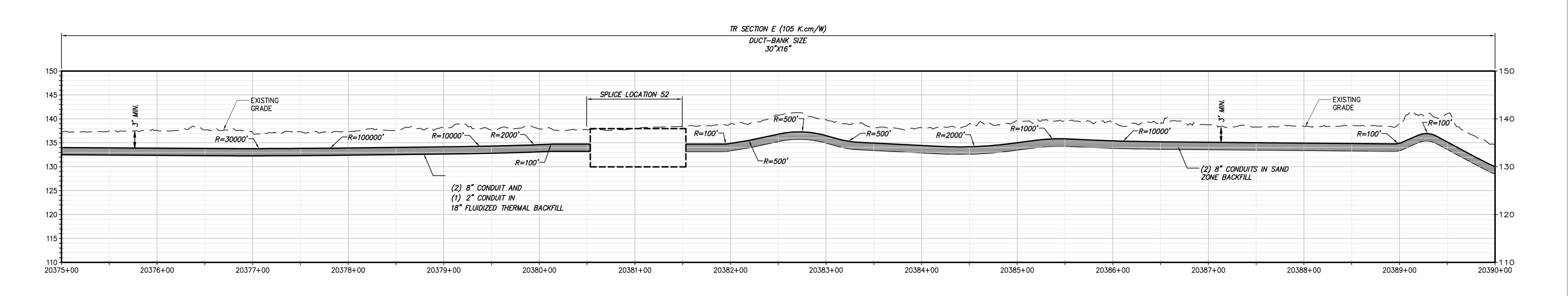
CHAMPLAIN HUDSON POWER EXPRESS	_
SEGMENT 3 - PACKAGE 2 - FORT ANN TO KINGSBURY	_
STA. 20360+00 TO STA. 20375+00 PLAN AND PROFILE	_

KIEWIT PROJECT NO. 21162 CHA PROJECT NO. 066076 DRAWING NO.

C-125

XXX OF XXX

AS NOTED DATE



STA. 20375+00 TO STA. 20390+00 PROFILE VIEW SCALE: H: 1" = 50' V: 1" = 10'







IT IS A VIOLATION OF LAW FOR ANY PERSON, UNLESS THEY ARE ACTING UNDER THE DIRECTION OF A LICENSED PROFESSIONAL ENGINEER, ARCHITECT, LANDSCAPE ARCHITECT OR LAND SURVEYOR TO ALTER AN ITEM IN ANY WAY. IF AN ITEM BEARING THE STAMP OF A LICENSED PROFESSIONAL IS ALTERED, THE ALTERING ENGINEER, ARCHITECT, LANDSCAPE ARCHITECT OR LAND SURVEYOR SHALL STAMP THE DOCUMENT AND INCLUDE THE NOTATION "ALTERED BY" FOLLOWED BY THEIR SIGNATURE, THE DATE OF SUCH ALTERATION, AND A SPECIFIC DESCRIPTION
OF THE ALTERATION.

D	04/28/2022	60% SUBMISSION	JM	JR	┤ ;
С	03/04/2022	PROGRESS SUBMISSION	JM	JR	
В	02/23/2022	PROGRESS SUBMISSION	JM	JR	
Α	01/26/2022	30% SUBMISSION	JM	JR	
No.	DATE	SUBMITTAL / REVISION DESCRIPTION	DB	APP	DF

CHAMPLAIN HUDSON POWER EXPRESS
SEGMENT 3 - PACKAGE 2 - FORT ANN TO KINGSBURY
STA. 20375+00 TO STA. 20390+00 PLAN AND PROFILE

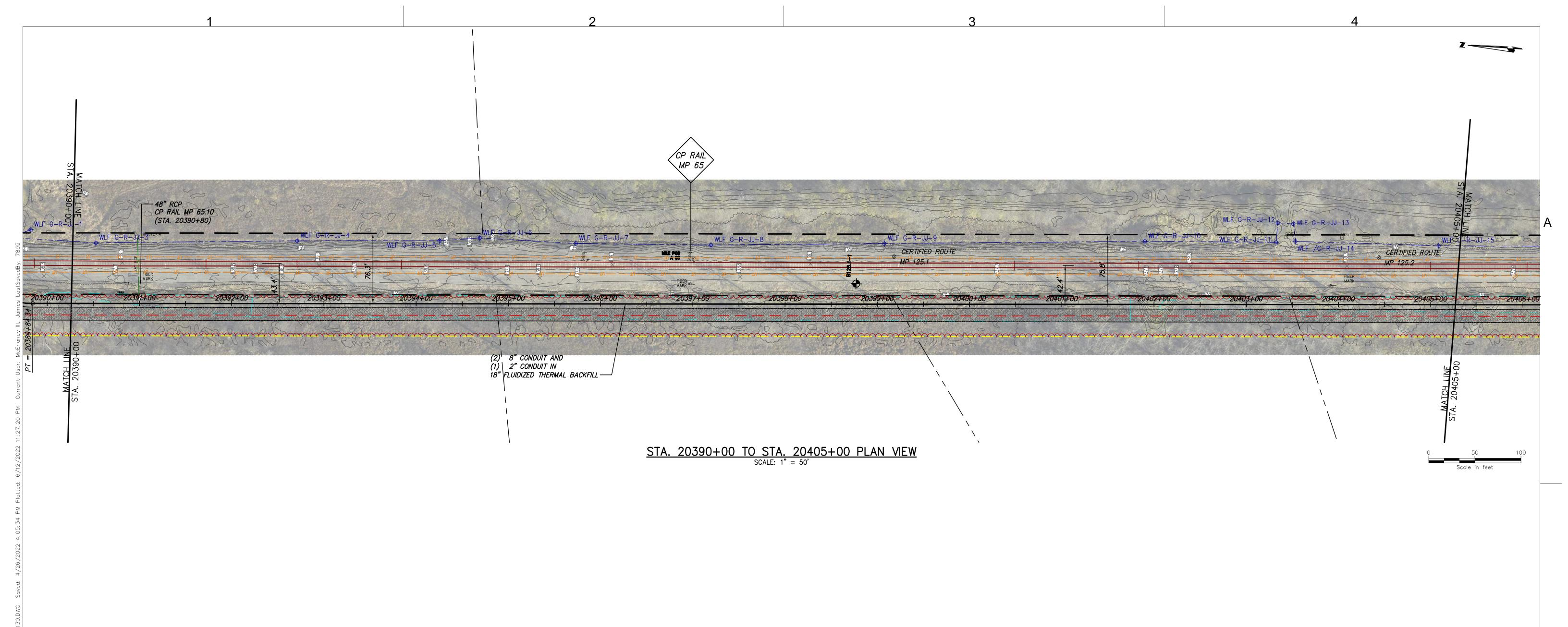
C-126

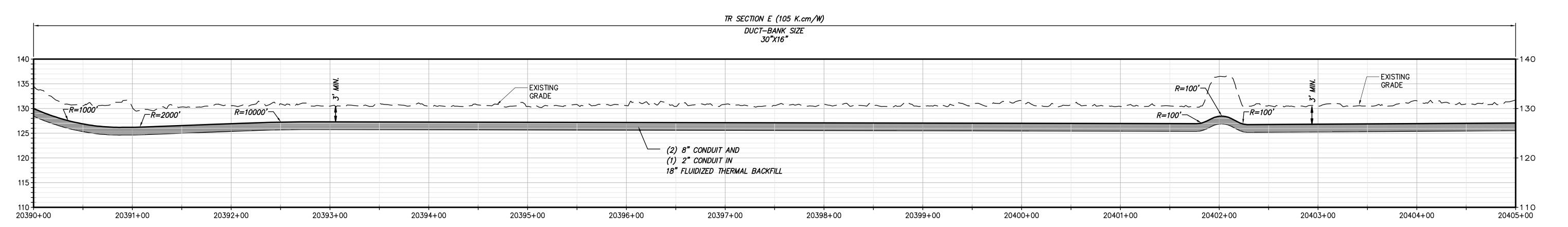
OTED **DATE 03/04/2**

APP DRAWN BY: XXX DESIGNED BY: XXX APPROVED BY: XXX REV. NO. X SH.NO.

 AS NOTED
 DATE
 03/04/2022

 X
 SH.NO.
 XXX
 OF XXX





STA. 20390+00 TO STA. 20405+00 PROFILE VIEW SCALE: H: 1" = 50' V: 1" = 10'







IT IS A VIOLATION OF LAW FOR ANY PERSON, UNLESS THEY ARE ACTING UNDER THE DIRECTION OF A LICENSED PROFESSIONAL ENGINEER, ARCHITECT, LANDSCAPE ARCHITECT OR LAND SURVEYOR TO ALTER AN ITEM IN ANY WAY. IF AN ITEM BEARING THE STAMP OF A LICENSED PROFESSIONAL IS ALTERED, THE ALTERING ENGINEER, ARCHITECT, LANDSCAPE ARCHITECT OR LAND SURVEYOR SHALL STAMP THE DOCUMENT AND INCLUDE THE NOTATION "ALTERED BY" FOLLOWED BY THEIR SIGNATURE, THE DATE OF SUCH ALTERATION, AND A SPECIFIC DESCRIPTION
OF THE ALTERATION.

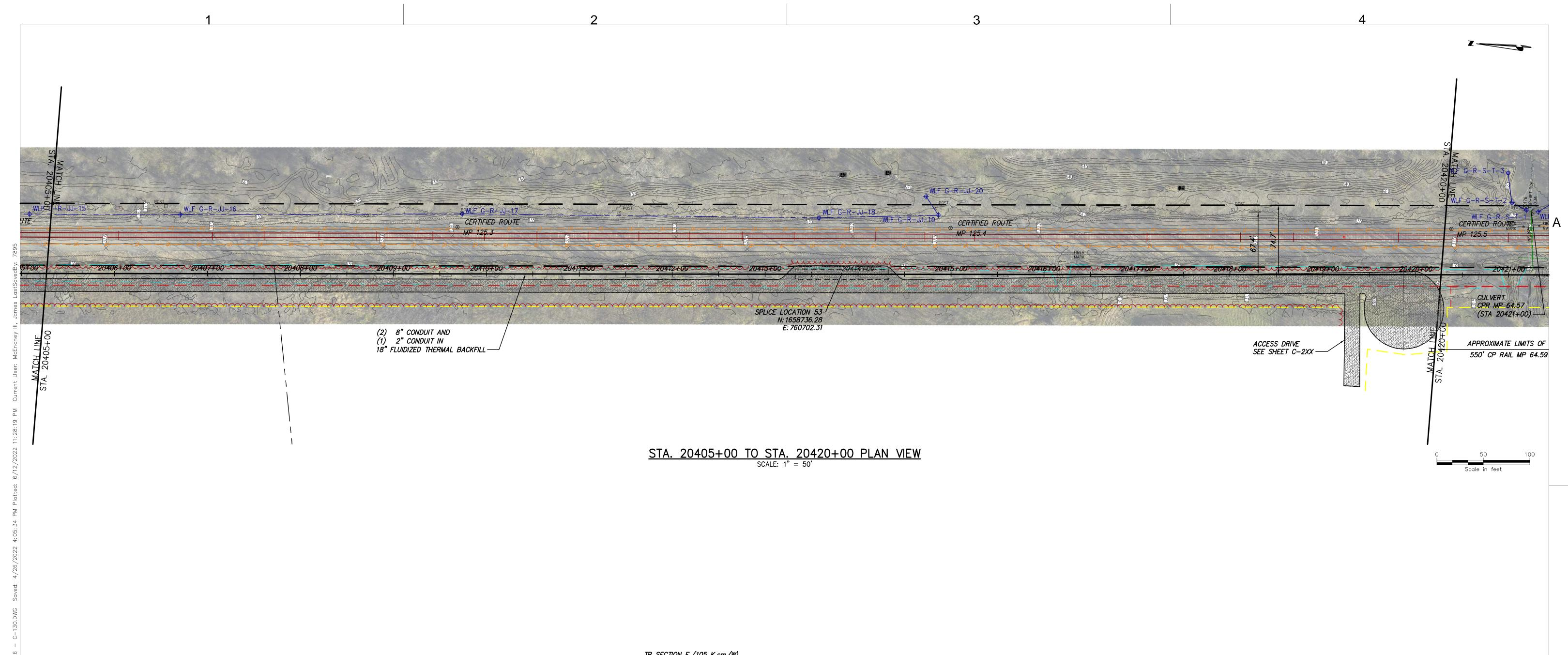
					CHAMPLAIN HUDSON POWER EX
					CHAIMPLAIN HUDSON FUVER E
					SEGMENT 3 - PACKAGE 2 - FORT ANN TO KII
					CTA 20200 . 00 TO CTA 2040E . 00 DLANIAN
D	04/28/2022	60% SUBMISSION	JM	JR	STA. 20390+00 TO STA. 20405+00 PLAN AN
С	03/04/2022	PROGRESS SUBMISSION	JM	JR	
В	02/23/2022	PROGRESS SUBMISSION	JM	JR	
Α	01/26/2022	30% SUBMISSION	JM	JR	
No.	DATE	SUBMITTAL / REVISION DESCRIPTION	DB	APP	P DRAWN DV: NOV DESIGNED DV: NOV ADDROVED DV: NOV
				' " '	P DRAWN BY: XXX DESIGNED BY: XXX APPROVED BY: XXX REV. NO.

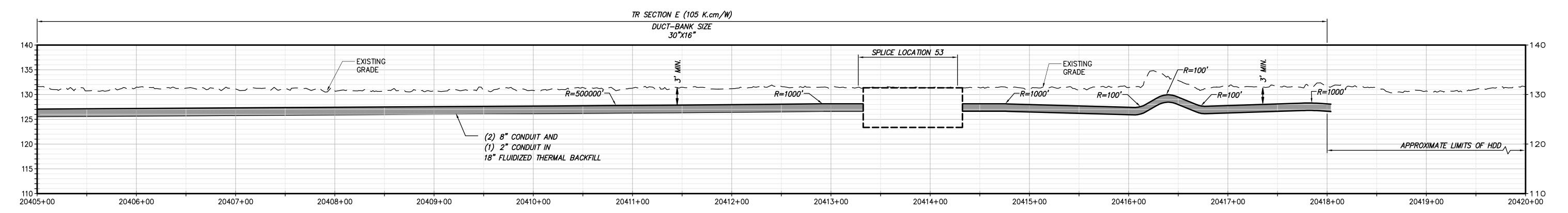
CHAMPLAIN HUDSON POWER EXPRESS SEGMENT 3 - PACKAGE 2 - FORT ANN TO KINGSBURY STA. 20390+00 TO STA. 20405+00 PLAN AND PROFILE KIEWIT PROJECT NO. 21162 CHA PROJECT NO. 066076 DRAWING NO.

C-127

AS NOTED DATE

XXX OF XXX





STA. 20405+00 TO STA. 20420+00 PROFILE VIEW SCALE: H: 1" = 50' V: 1" = 10'







IT IS A VIOLATION OF LAW FOR ANY PERSON, UNLESS THEY ARE ACTING UNDER THE DIRECTION OF A LICENSED PROFESSIONAL ENGINEER, ARCHITECT, LANDSCAPE ARCHITECT OR LAND SURVEYOR TO ALTER AN ITEM IN ANY WAY. IF AN ITEM BEARING THE STAMP OF A LICENSED PROFESSIONAL IS ALTERED, THE ALTERING ENGINEER, ARCHITECT, LANDSCAPE ARCHITECT OR LAND SURVEYOR SHALL STAMP THE DOCUMENT AND INCLUDE THE NOTATION "ALTERED BY" FOLLOWED BY THEIR SIGNATURE, THE DATE OF SUCH ALTERATION, AND A SPECIFIC DESCRIPTION
OF THE ALTERATION.

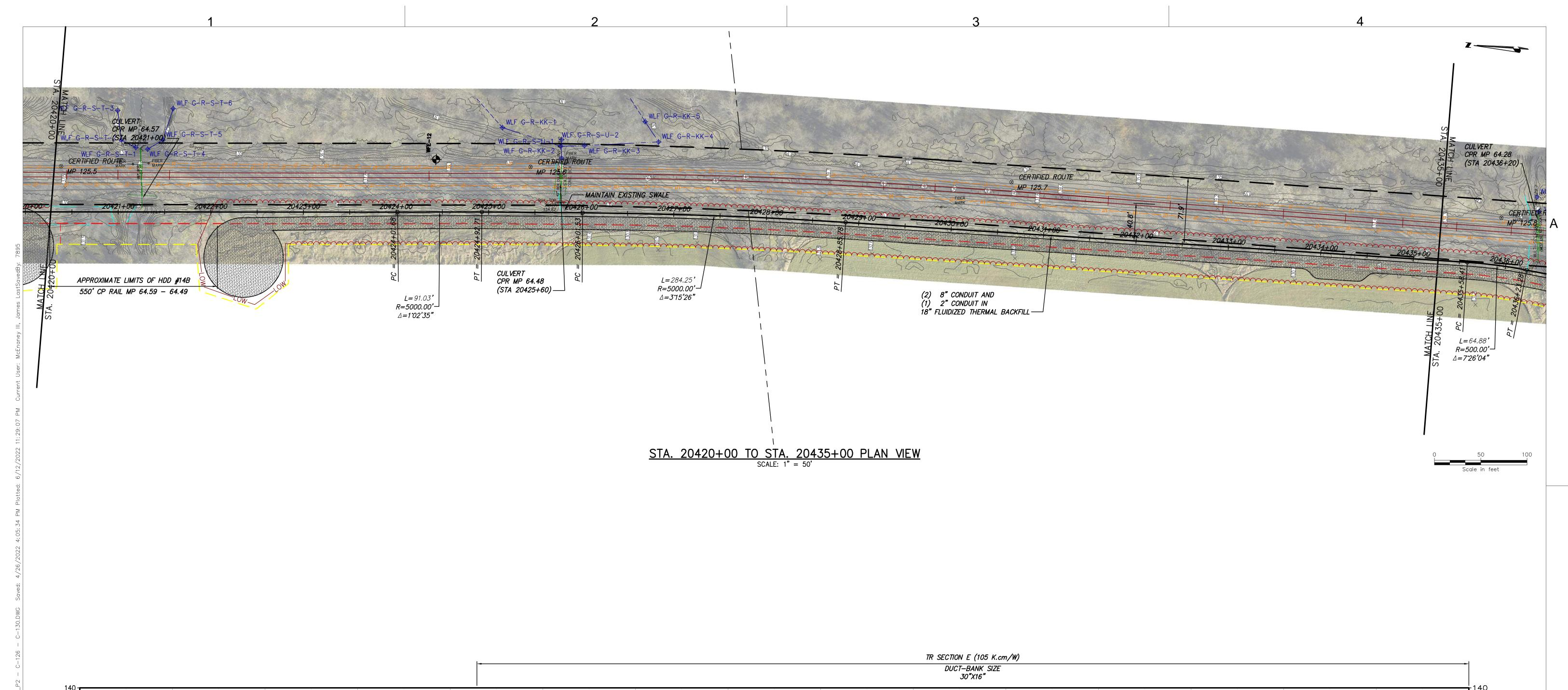
					CHAMPLAIN HUDSON POWER EX SEGMENT 3 - PACKAGE 2 - FORT ANN TO KIN
D	04/28/2022	60% SUBMISSION	JM	JR	STA. 20405+00 TO STA. 20420+00 PLAN AN
С	03/04/2022	PROGRESS SUBMISSION	JM	JR	
В	02/23/2022	PROGRESS SUBMISSION	JM	JR	
Α	01/26/2022	30% SUBMISSION	JM	JR	1
No.	DATE	SUBMITTAL / REVISION DESCRIPTION	DB	APP	DRAWN BY: XXX DESIGNED BY: XXX APPROVED BY: XXX REV. NO.

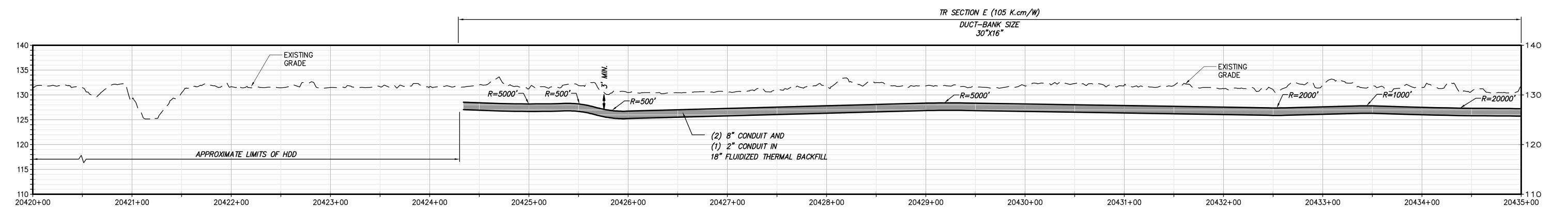
CHAMPLAIN HUDSON POWER EXPRESS SEGMENT 3 - PACKAGE 2 - FORT ANN TO KINGSBURY TA. 20405+00 TO STA. 20420+00 PLAN AND PROFILE KIEWIT PROJECT NO. 21162 CHA PROJECT NO. 066076 DRAWING NO.

C-128

AS NOTED DATE

XXX OF XXX





STA. 20420+00 TO STA. 20435+00 PROFILE VIEW SCALE: H: 1" = 50' V: 1" = 10'







IT IS A VIOLATION OF LAW FOR ANY PERSON, UNLESS THEY ARE
ACTING UNDER THE DIRECTION OF A LICENSED PROFESSIONAL
ENGINEER, ARCHITECT, LANDSCAPE ARCHITECT OR LAND
SURVEYOR TO ALTER AN ITEM IN ANY WAY. IF AN ITEM BEARING THE
STAMP OF A LICENSED PROFESSIONAL IS ALTERED, THE ALTERING
ENGINEER, ARCHITECT, LANDSCAPE ARCHITECT OR LAND
SURVEYOR SHALL STAMP THE DOCUMENT AND INCLUDE THE
NOTATION "ALTERED BY" FOLLOWED BY THEIR SIGNATURE, THE
DATE OF SUCH ALTERATION, AND A SPECIFIC DESCRIPTION
OF THE ALTERATION.

					[
D	04/28/2022	60% SUBMISSION	JM	JR	S
С	03/04/2022	PROGRESS SUBMISSION	JM	JR	
В	02/23/2022	PROGRESS SUBMISSION	JM	JR	
A	01/26/2022	30% SUBMISSION	JM	JR	
No.	DATE	SUBMITTAL / REVISION DESCRIPTION	DB	APP	DRA

CHAMPLAIN HUDSON POWER EXPRESS	_
SEGMENT 3 - PACKAGE 2 - FORT ANN TO KINGSBURY	_
STA. 20420+00 TO STA. 20435+00 PLAN AND PROFILE	_

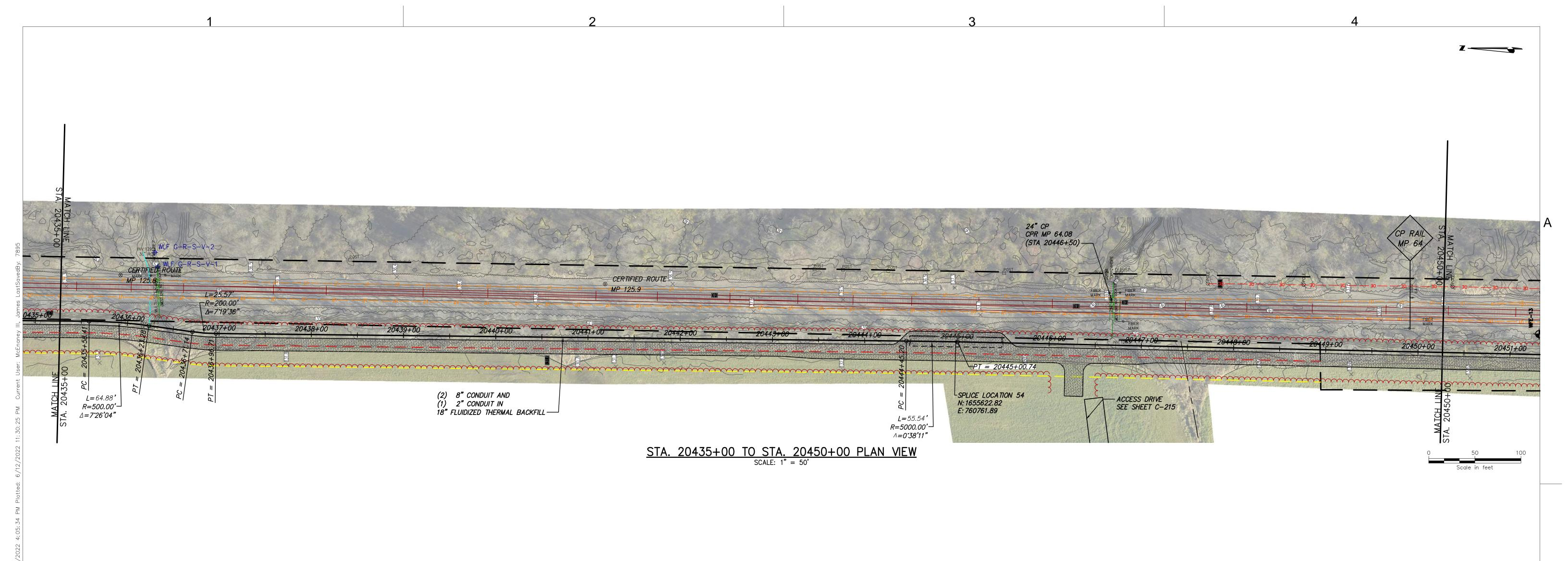
KIEWIT PROJECT NO. 21162 CHA PROJECT NO. 066076 DRAWING NO.

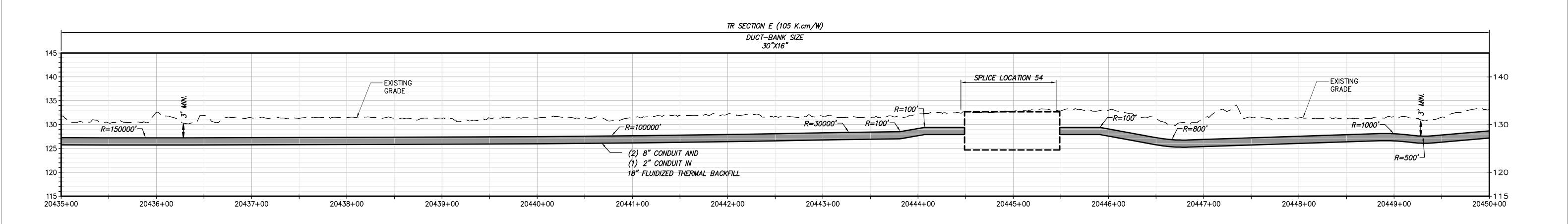
C-129

F 03/04/20

XXX OF XXX

DB APP DRAWN BY: XXX DESIGNED BY: XXX APPROVED BY: XXX REV. NO. X SH.NO.





STA. 20435+00 TO STA. 20450+00 PROFILE VIEW SCALE: H: 1" = 50' V: 1" = 10'







IT IS A VIOLATION OF LAW FOR ANY PERSON, UNLESS THEY ARE
ACTING UNDER THE DIRECTION OF A LICENSED PROFESSIONAL
ENGINEER, ARCHITECT, LANDSCAPE ARCHITECT OR LAND
SURVEYOR TO ALTER AN ITEM IN ANY WAY. IF AN ITEM BEARING THE
STAMP OF A LICENSED PROFESSIONAL IS ALTERED, THE ALTERING
ENGINEER, ARCHITECT, LANDSCAPE ARCHITECT OR LAND
SURVEYOR SHALL STAMP THE DOCUMENT AND INCLUDE THE
NOTATION "ALTERED BY" FOLLOWED BY THEIR SIGNATURE, THE
DATE OF SUCH ALTERATION, AND A SPECIFIC DESCRIPTION
OF THE ALTERATION.

					CHAMP	LAIN HU	JDS	SON PO'	WE	REX
					SEGMENT	Γ3-PACK	4GE	2 - FORT A	NN	TO KIN
					CTA 20425	. 00 TO C	T ^	20450+00		\
D	04/28/2022	60% SUBMISSION	JM	JR	STA. 20435	+00 10 5	IA.	20450+00	PL/	AIN AINL
С	03/04/2022	PROGRESS SUBMISSION	JM	JR						
В	02/23/2022	PROGRESS SUBMISSION	JM	JR						
Α	01/26/2022	30% SUBMISSION	JM	JR						
No.	DATE	SUBMITTAL / REVISION DESCRIPTION	DB	APP	DRAWN BY: XXX	DESIGNED BV:	vvv	APPROVED BY:	VVV	SCALE
					DICAWN DI. AAA	DESIGNED D1.	^^^	AFFINOVED DI.	^^^	REV. NO.

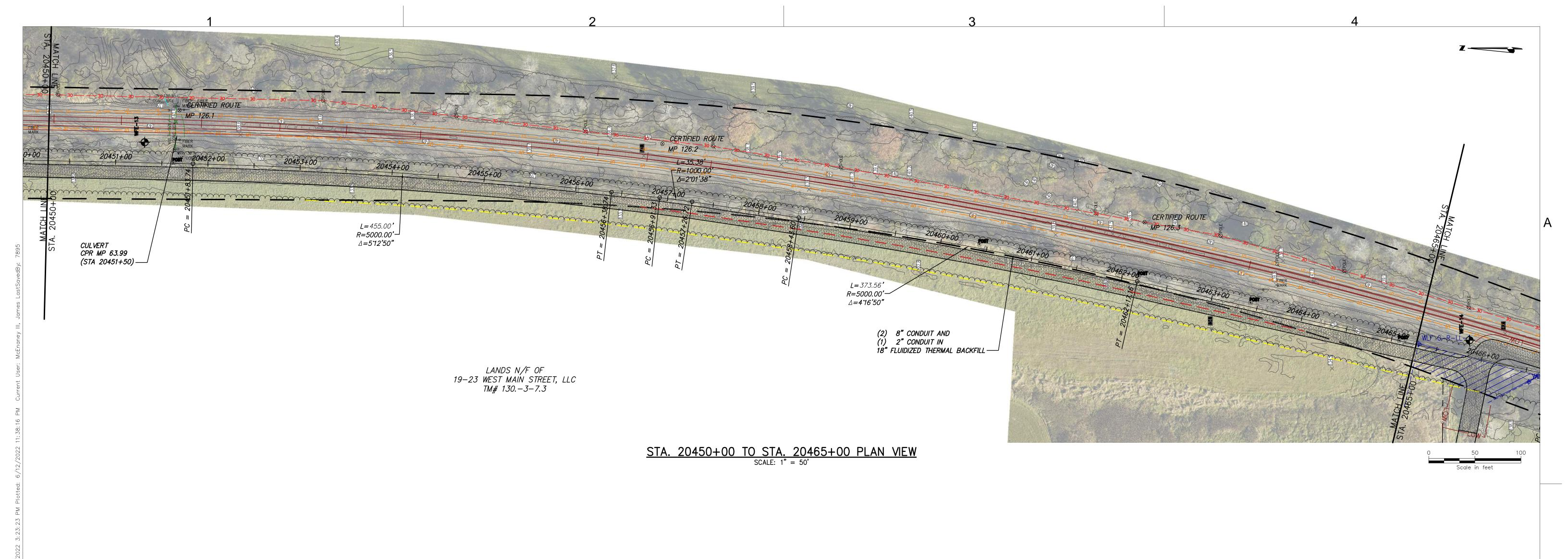
CHAMPLAIN HUDSON POWER EXPRESS
SEGMENT 3 - PACKAGE 2 - FORT ANN TO KINGSBURY
STA. 20435+00 TO STA. 20450+00 PLAN AND PROFILE

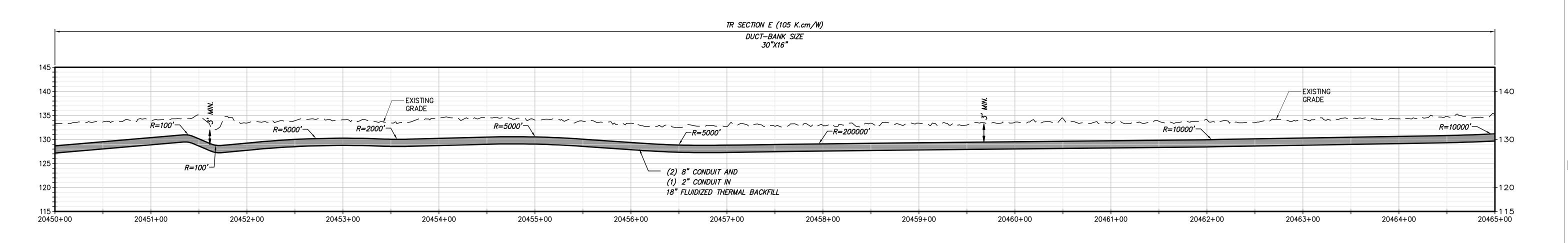
KIEWIT PROJECT NO. 21162 CHA PROJECT NO. 066076 DRAWING NO.

C-130

AS NOTED DATE

XXX OF XXX





STA. 20450+00 TO STA. 20465+00 PROFILE VIEW SCALE: H: 1" = 50' V: 1" = 10'







IT IS A VIOLATION OF LAW FOR ANY PERSON, UNLESS THEY ARE ACTING UNDER THE DIRECTION OF A LICENSED PROFESSIONAL ENGINEER, ARCHITECT, LANDSCAPE ARCHITECT OR LAND SURVEYOR TO ALTER AN ITEM IN ANY WAY. IF AN ITEM BEARING THE STAMP OF A LICENSED PROFESSIONAL IS ALTERED, THE ALTERING
ENGINEER, ARCHITECT, LANDSCAPE ARCHITECT OR LAND SURVEYOR SHALL STAMP THE DOCUMENT AND INCLUDE THE NOTATION "ALTERED BY" FOLLOWED BY THEIR SIGNATURE, THE DATE OF SUCH ALTERATION, AND A SPECIFIC DESCRIPTION
OF THE ALTERATION.

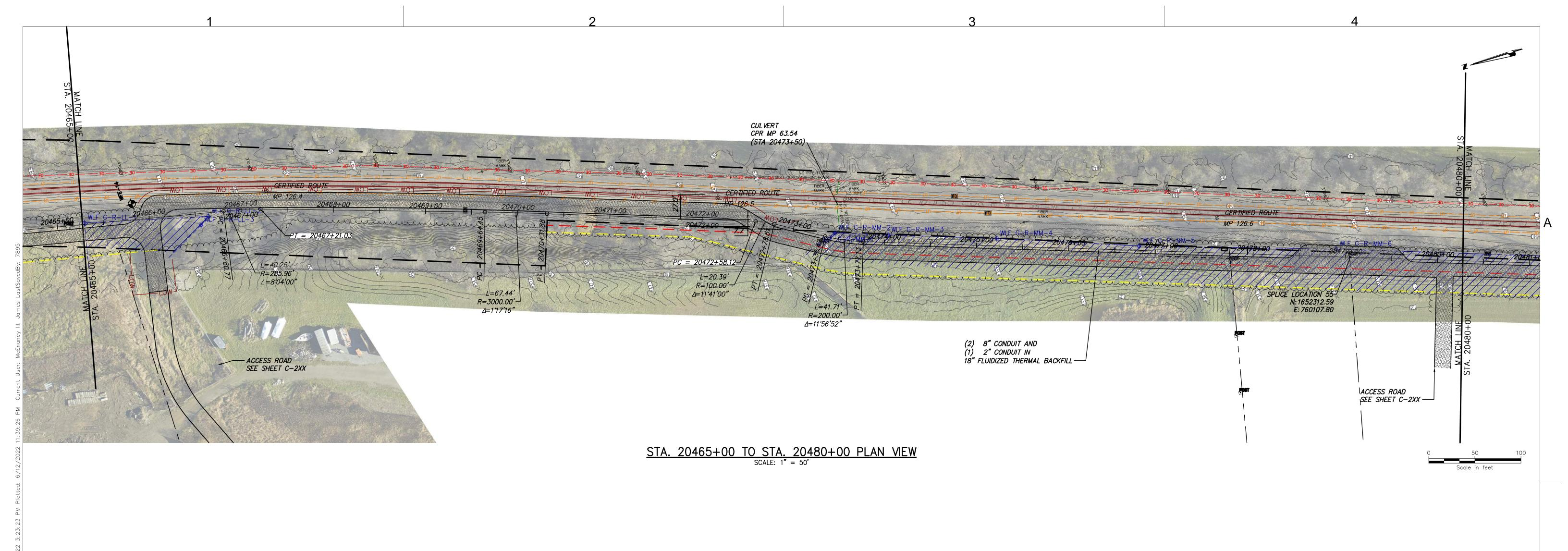
					} (
D	04/28/2022	60% SUBMISSION	JM	JR	S
С	03/04/2022	PROGRESS SUBMISSION	JM	JR	
В	02/23/2022	PROGRESS SUBMISSION	JM	JR	
Α	01/26/2022	30% SUBMISSION	JM	JR	
No.	DATE	SUBMITTAL / REVISION DESCRIPTION	DB	APP	DRA

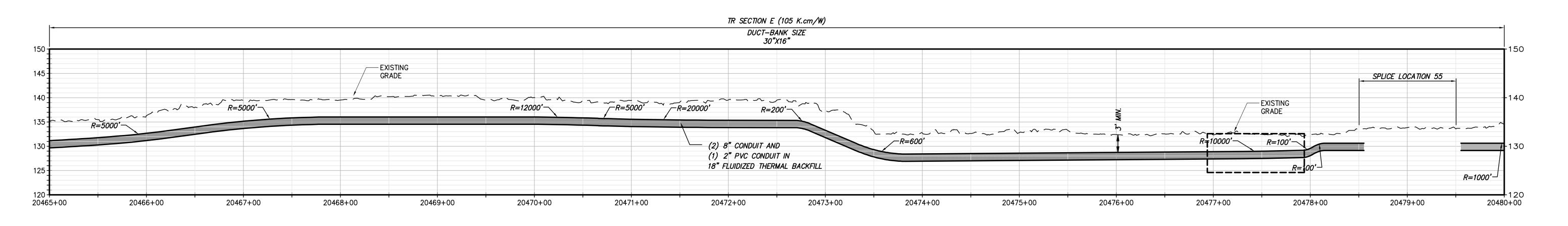
CHAMPLAIN HUDSON POWER EXPRESS
SEGMENT 3 - PACKAGE 2 - FORT ANN TO KINGSBURY
STA. 20450+00 TO STA. 20465+00 PLAN AND PROFILE

KIEWIT PROJECT NO. 21162 CHA PROJECT NO. 066076 DRAWING NO.

C-131

RAWN BY: XXX DESIGNED BY: XXX APPROVED BY: XXX REV. NO. AS NOTED DATE X SH.NO. XXX OF XXX





STA. 20465+00 TO STA. 20480+00 PROFILE VIEW SCALE: H: 1" = 50' V: 1" = 10'







IT IS A VIOLATION OF LAW FOR ANY PERSON, UNLESS THEY ARE
ACTING UNDER THE DIRECTION OF A LICENSED PROFESSIONAL
ENGINEER, ARCHITECT, LANDSCAPE ARCHITECT OR LAND
SURVEYOR TO ALTER AN ITEM IN ANY WAY. IF AN ITEM BEARING THE
STAMP OF A LICENSED PROFESSIONAL IS ALTERED, THE ALTERING
ENGINEER, ARCHITECT, LANDSCAPE ARCHITECT OR LAND
SURVEYOR SHALL STAMP THE DOCUMENT AND INCLUDE THE
NOTATION "ALTERED BY" FOLLOWED BY THEIR SIGNATURE, THE
DATE OF SUCH ALTERATION, AND A SPECIFIC DESCRIPTION
OF THE ALTERATION.

D	04/28/2022	60% SUBMISSION	JM	JR	S
С	03/04/2022	PROGRESS SUBMISSION	JM	JR	
В	02/23/2022	PROGRESS SUBMISSION	JM	JR	1
Α	01/26/2022	30% SUBMISSION	JM	JR	
No.	DATE	SUBMITTAL / REVISION DESCRIPTION	DB	APP	DRA

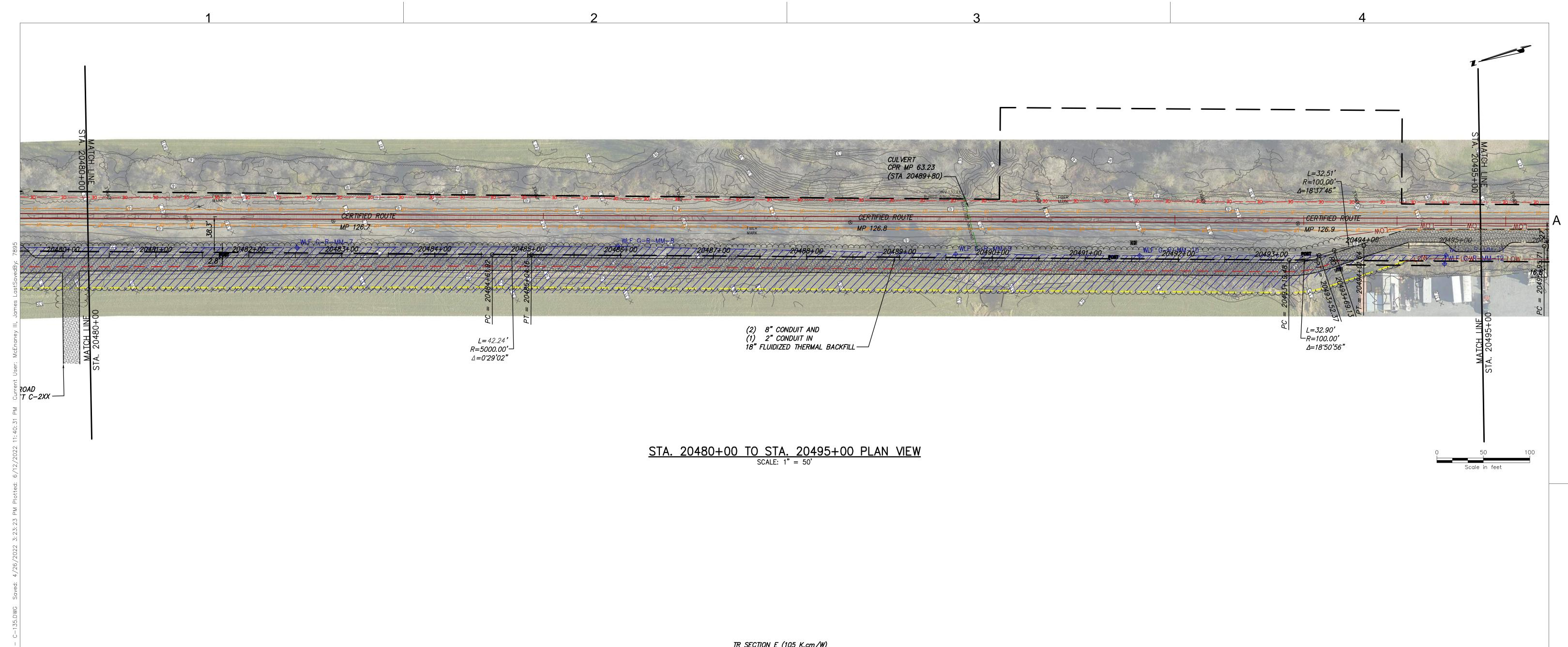
CHAMPLAIN HUDSON POWER EXPRESS	_
SEGMENT 3 - PACKAGE 2 - FORT ANN TO KINGSBURY	_
STA. 20465+00 TO STA. 20480+00 PLAN AND PROFILE	

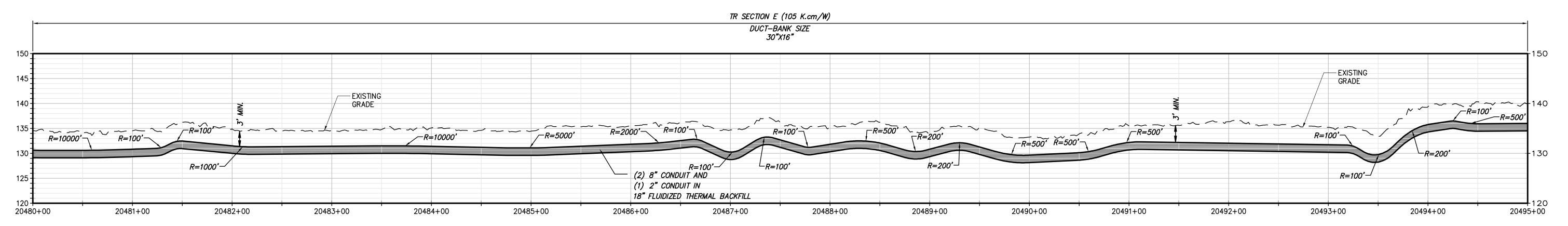
KIEWIT PROJECT NO. 21162 CHA PROJECT NO. 066076 DRAWING NO.

C-132

XXX OF XXX

DRAWN BY: XXX DESIGNED BY: XXX APPROVED BY: XXX REV. NO. AS NOTED DATE X SH.NO.





STA. 20480+00 TO STA. 20495+00 PROFILE VIEW SCALE: H: 1" = 50' V: 1" = 10'







IT IS A VIOLATION OF LAW FOR ANY PERSON, UNLESS THEY ARE ACTING UNDER THE DIRECTION OF A LICENSED PROFESSIONAL ENGINEER, ARCHITECT, LANDSCAPE ARCHITECT OR LAND SURVEYOR TO ALTER AN ITEM IN ANY WAY. IF AN ITEM BEARING THI STAMP OF A LICENSED PROFESSIONAL IS ALTERED, THE ALTERING ENGINEER, ARCHITECT, LANDSCAPE ARCHITECT OR LAND SURVEYOR SHALL STAMP THE DOCUMENT AND INCLUDE THE NOTATION "ALTERED BY" FOLLOWED BY THEIR SIGNATURE, THE DATE OF SUCH ALTERATION.	Ξ
OF THE ALTERATION.	

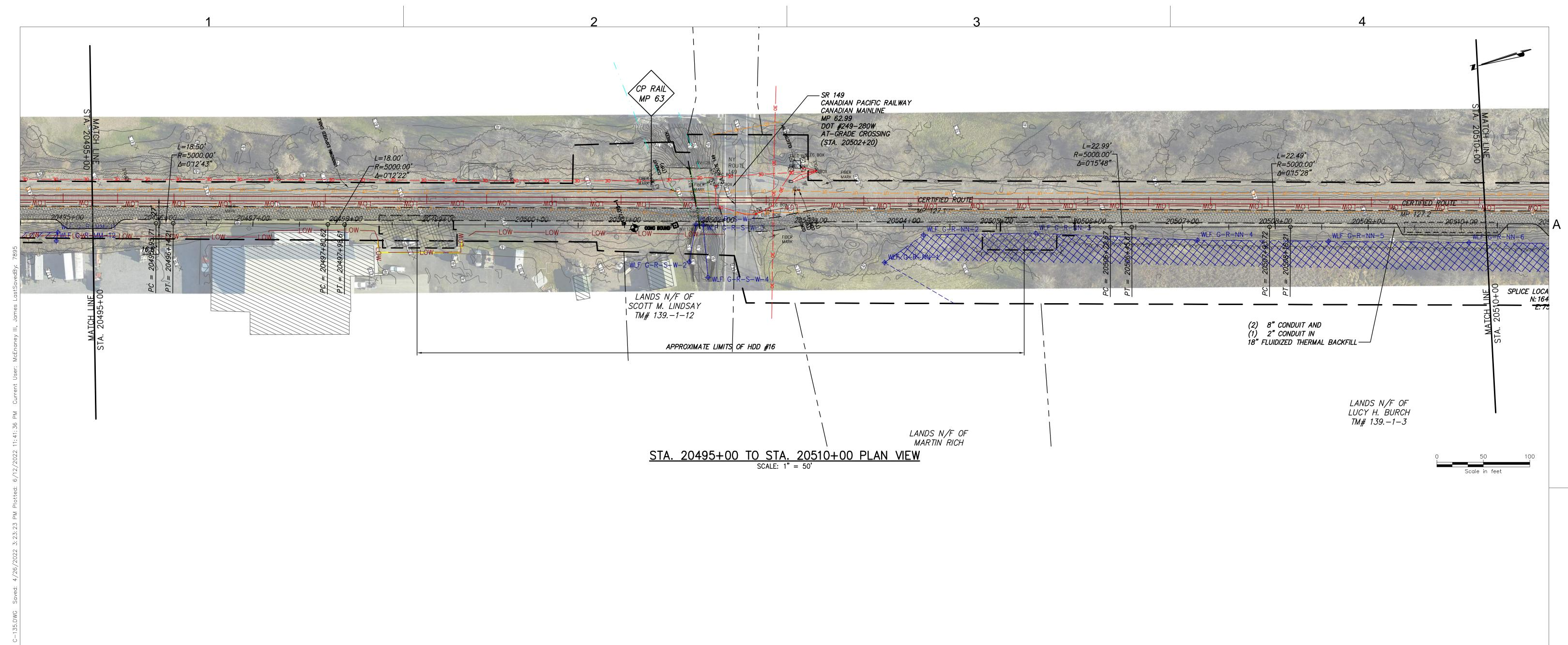
					CHAMP	I AINI LI			^\ \//[D EV
					SEGMEN	T 3 - PACŁ	(AGE	2 - FORT		TO KIN
					STA. 2048	0 . 00 TO	CT A	20405+0	O DI	Λ N Ι Λ N Ι Γ
D	04/28/2022	60% SUBMISSION	JM	JR	51A. 2046	0+00 10 3	5 I A.	20495+0	UPL	AIN AINL
С	03/04/2022	PROGRESS SUBMISSION	JM	JR						
В	02/23/2022	PROGRESS SUBMISSION	JM	JR						
Α	01/26/2022	30% SUBMISSION	JM	JR						
No.	DATE	SUBMITTAL / REVISION DESCRIPTION	DB	APP	DDAMALDY 100	DEGIONED D		ADDDOVED I	3 V	SCALE
140.	DAIL	SOBINITIAL / NEVISION DESCRIPTION			DRAWN BY: XXX	DESIGNED BY	r: xxx	APPROVED	SY: XXX	REV. NO.

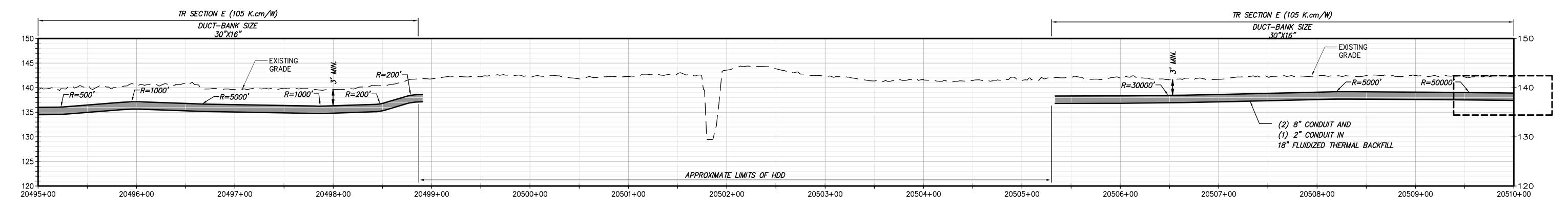
CHAMPLAIN HUDSON POWER EXPRESS	
SEGMENT 3 - PACKAGE 2 - FORT ANN TO KINGSBURY	
STA. 20480+00 TO STA. 20495+00 PLAN AND PROFILE	

KIEWIT PROJECT NO. 21162 CHA PROJECT NO. 066076 DRAWING NO.

C-133

AS NOTED DATE X SH.NO. XXX OF XXX





STA. 20495+00 TO STA. 20510+00 PROFILE VIEW SCALE: H: 1" = 50' V: 1" = 10'







IT IS A VIOLATION OF LAW FOR ANY PERSON, UNLESS THEY ARE ACTING UNDER THE DIRECTION OF A LICENSED PROFESSIONAL ENGINEER, ARCHITECT, LANDSCAPE ARCHITECT OR LAND SURVEYOR TO ALTER AN ITEM IN ANY WAY. IF AN ITEM BEARING THE STAMP OF A LICENSED PROFESSIONAL IS ALTERED, THE ALTERING ENGINEER, ARCHITECT, LANDSCAPE ARCHITECT OR LAND SURVEYOR SHALL STAMP THE DOCUMENT AND INCLUDE THE NOTATION "ALTERED BY" FOLLOWED BY THEIR SIGNATURE, THE DATE OF SUCH ALTERATION, AND A SPECIFIC DESCRIPTION OF THE ALTERATION.
DATE OF SUCH ALTERATION, AND A SPECIFIC DESCRIPTION

					CHAMPLAIN HUDSON POWER EX SEGMENT 3 - PACKAGE 2 - FORT ANN TO KIN
-	0.4.100.10000		18.4	10	STA. 20495+00 TO STA. 20510+00 PLAN AND
D	04/28/2022	60% SUBMISSION	JM	JR	317 (1 20 100 100 10 017 (1 200 10 100 1 E7 (14 7 (14 E
С	03/04/2022	PROGRESS SUBMISSION	JM	JR	
В	02/23/2022	PROGRESS SUBMISSION	JM	JR	
Α	01/26/2022	30% SUBMISSION	JM	JR	
No.	DATE	SUBMITTAL / REVISION DESCRIPTION	DB	APP	DRAWN BY: XXX DESIGNED BY: XXX APPROVED BY: XXX REV. NO.

CHAMPLAIN HUDSON POWER EXPRESS SEGMENT 3 - PACKAGE 2 - FORT ANN TO KINGSBURY TA. 20495+00 TO STA. 20510+00 PLAN AND PROFILE

KIEWIT PROJECT NO. 21162 CHA PROJECT NO. 066076 DRAWING NO.

C-134

XXX OF XXX

AS NOTED DATE